

REQUEST FOR PROJECT/PROGRAMME FUNDING FROM ADAPTATION FUND

The annexed form should be completed and transmitted to the Adaptation Fund Board Secretariat by email or fax.

Please type in the responses using the template provided. The instructions attached to the form provide guidance to filling out the template.

Please note that a project/programme must be fully prepared (i.e., fully appraised for feasibility) when the request is submitted. The final project/programme document resulting from the appraisal process should be attached to this request for funding.

Complete documentation should be sent to

The Adaptation Fund Board Secretariat 1818 H Street NW MSN G6-602 Washington, DC. 20433 U.S.A

Fax: +1 (202) 522-3240/5

Email: secretariat@adaptation-fund.org



DATE OF RECEIPT:
ADAPTATION FUND PROJECT ID:
(For Adaptation Fund Board
Secretariat Use Only)

PROJECT/PROGRAMME PROPOSAL

PART I: PROJECT/PROGRAMME INFORMATION

PROJECT/PROGRAMME CATEGORY: REGULAR PROJECT

COUNTRY/IES: REPUBLIC OF MAURITIUS (ROM)

TITLE OF PROJECT/PROGRAMME: CLIMATE CHANGE ADAPTATION PROGRAMME IN

THE COASTAL ZONE OF MAURITIUS

TYPE OF IMPLEMENTING ENTITY: MULTILATERAL IMPLEMENTING ENTITY

IMPLEMENTING ENTITY: UNDP

EXECUTING ENTITY/IES: MINISTRY OF ENVIRONMENT AND SUSTAINABLE

DEVELOPMENT, GOVERNMENT OF MAURITIUS

AMOUNT OF FINANCING REQUESTED: \$9,119, 240

■ PROJECT / PROGRAMME BACKGROUND AND CONTEXT:

Provide brief information on the problem the proposed project/programme is aiming to solve. Outline the economic social, development and environmental context in which the project would operate.

- 1. As a Small Island Developing State (SIDS), the Republic of Mauritius (including Mauritius, Rodrigues, Agalega, and various small islets) ROM is particularly vulnerable to the adverse effects of climate change, especially in the coastal zone¹, where a convergence of accelerating sea level rise and increasing frequency and intensity of tropical cyclones (with more intense rainfall events and stronger winds) will result in considerable economic loss, humanitarian stresses, and environmental degradation this in a narrow, sensitive strip upon which the country is so dependent. The following section clarifies the climate change scenario for ROM in terms of future predictions, current trends, linkages to coastal functions, the observed vulnerabilities of coastal areas of ROM, and the social and economic importance of these vulnerable coastal areas (i.e., the implications of *not* adapting)².
- 2. The IPCC regional models, including the Indian Ocean, indicate the following future climate scenario for the region:
- an increase in mean annual temperature of up to 3.8°C by 2100 (an increase of 1°C has already been observed in Mauritius in the last fifty years³);
- a declining trend in total annual rainfall, but an increase in the frequency of intense rainfall episodes (both have already been evident in Mauritius in the last 50 years⁴);

¹ In this document, the "coastal zone" includes the physical entity of the reefs, lagoons, beaches, and immediate backshore area that is subject to occasional flooding during surges and spring tides, which is the main subject of the proposal; issues such as salinization and loss of agricultural land near coastal areas are not addressed in this proposal..

³ Mauritius Meteorological Services (MMS): Climate change impacts on Mauritius. 2008.

Note that the First National Communication also included climate change impacts on agriculture, water resources, fisheries, health and well-being, land-use change and forestry, and biodiversity. These are not addressed in this proposal.

⁴ MMS, 2008 and G. Gastineau, and B. J. Soden, 2009. Model projected changes of extreme wind events in response to global

- sea level rise (SLR) of 18 59 cm by 2100 (the current rate of SLR in Mauritius indicates about 35 cm, if the rate remains constant over the next 90 years⁵);
- an increase in the intensity and rate of intensification of tropical cyclones (already evident since 1975⁶).
- 3. Despite the relatively long time horizon for these possible climate changes, and the fairly wide range of predictions, the concern in ROM is very immediate and the call for action (practical adaptation policies and measures) is now louder, reflecting a variety of important factors. These are discussed below, as context for the proposed project and to sharpen the focus on what is required in the way of solutions.
- 4. First of all, the visible and measurable effects of climate change in the coastal zone of ROM have become more apparent over the last ten years, reflecting *increases in the rate of negative changes* in the coastal zone, due to climate change, and an *increase in the number of vulnerable sites*. For example, Mauritius Meteorological Services data indicate that the rate of sea level rise (measured in Port Louis) has averaged 3.8 mm/year over the last five years (albeit a short timeframe sample); this compares to an average of 2.1 mm/year over the last 22 years. The net measured sea level reflects a compounded effect of real sea level rise (absolute water volume increase and more low pressure systems) and a higher frequency and height of waves; i.e., water piled up at that location both of which have real implications for coastal areas (surge flooding and erosion see Figure 1). For example, on May 12, 2007, an extra-tropical cyclone south of the island of Mauritius created 10 metre offshore swells within a period of 18 seconds, traveling 50 km/hr, and hitting the south coast as 5-6 metre swells on top of a high tide, resulting in extensive flooding and erosion⁷. The state of coastal vulnerability is therefore *not* stable; there is no time to spare, as the potential cost of remediation will continue to go up, and not likely in a linear manner.
- 5. There is a direct linkage between climate change effects on coastal ecosystem services (especially coral reefs and lagoons) and the integrity of the whole coastal zone of ROM. In particular, there is scientific evidence that increases in sea temperature have led to increased frequency and areal extent of coral bleaching8, which contributes to a failure of the wave attenuation function of reefs. This leads to increased beach erosion rates and loss of lagoonal sediments, especially during storm events (for example, intense tropical cyclone Gamede, in February 2007, which resulted in severe beach erosion on the northern and western coasts of the island of Mauritius and at St. Brandon⁹). There is also evidence that coral growth rates, especially in the passes through the barrier reef, are unable to maintain equilibrium with the current rate of sea level rise 10, due to the compound effect of recently accelerated SLR, bleaching, accumulated storm damage, increased frequency of freshwater and turbidity events in lagoons (due to storms), and ongoing stresses from local human activities (discharge of wastewater, and anchor damage); Mon Choisy in the north is a good example. Measurements at five key beaches around the island of Mauritius indicate that erosion rates in the last 10-15 years have increased, relative to earlier periods, reflecting this lagging coral growth rate, as well as SLR and storm events.

warming, Geophys. Res. Lett. 36, L10810, doi:10.1029/2009GL037500.

⁵ Mauritius Meteorological Services: Climate change impacts on Mauritius. 2008.

⁶ MMS, 2008 and Lal, M., Harasawa, H., Takahashi, K. 2002. Future climate change and its impacts over Small Island Developing States. *Climate Research* **19**: 179 – 192.

⁷ MMS. 2008. Technical Report CS28. Cyclone Season of the Southwest Indian Ocean, 2006-2007.

 $^{^{8}}$ University of Mauritius: Inception Workshop discussions, September 13, 2010.

⁹ MMS. 2008. Technical Report CS28. Cyclone Season of the Southwest Indian Ocean, 2006-2007.

¹⁰ Ministry of Environment and Sustainable Development; ICZM Division observations.

- 6. As coral reefs lose the race with sea level rise, it is imperative that the critical ecosystem function of wave attenuation be replaced in some manner (such as detached, submerged berms in lagoons, adjacent to eroding beaches, to encourage retention of sand in the littoral cell, and eventual beach replenishment). There are few practical alternatives. Rehabilitation of coral reefs is extremely challenging, since traditional methods, such as coral transplants and artificial reefs, are such small interventions in a coral reef system that is under pervasive pressure. Any new coral patches or rehabilitated areas would still be under the same pressures as the whole reef system, including rising sea level (accelerating), increased storm frequency, and bleaching events. Equally important is the need for a monitoring system that tracks the correlation between key ecosystem functions and weather events, to sharpen the understanding of coastal processes in ROM and the extent to which their variability is driven by climate change, which will in turn continue to inform and fine-tune the design of appropriate interventions.
- 7. Due to a combination of topography, a very high rate of private land holding in the coastal areas of the island of Mauritius (especially the old sugar estates), high population density (626 people/km²), and the need for proximity to lagoons to maintain coastal livelihoods, there are almost no financially viable options to move vulnerable communities in coastal areas (many of which are perched on beach crests on Government land; e.g., Riviere des Galets, in the south, and Quatre Soeurs, in the east) to alternative locations. Adaptation therefore requires *in situ* changes in behaviour and site management, and appropriate technical interventions, as well as early warning systems that provide enough time for communities to move away from areas where the risk of storm surge and flooding is imminent. For example, Baie du Tombeau (west coast of the island of Mauritius) has more than 400 buildings and 2.2 km of road that would be affected by a wave run-up just one metre higher than normal, which could lead to a range of impacts, from just a loss of goods due to seawater contamination to real infrastructure damage¹¹.
- 8. The baseline situation for the coastal zone of ROM is already compromised, such that natural fragility has been compounded with the mistakes of poor design and siting of infrastructure (for example, hard structures, such as gabions, and sometimes filao trees, in the dynamic beach zone), pollution in the lagoons, historical sandmining in the lagoons (illegal on the island of Mauritius since 2001; still legal in Rodrigues) and unregulated levels of tourism recreational activities, which stress beaches, lagoons, seagrass beds, and coral reefs. A particular concern is that private landowners and hotels undertake their own remedial measures (usually trying to save a beach, for example, using groynes or seawalls)¹² that are poorly informed, leading to adjacent beach loss, and eventually a total loss of the investment. Extremely clear and practical guidelines on design, siting, and nature of construction in coastal areas are required (as well as management of all waste inputs to the lagoon), taking into account the possible scenarios over the next 80-90 years. Under the Africa Adaptation Programme (see paragraph 64 for details), a legislative review of the EIA regulations is planned. The AF programme is expected to develop the EIA guidelines with respect to coastal protection and rehabilitation works. Regulatory requirements and guidlines will require effective dissemination and enforcement (therefore captured in policies and codified), as well as supporting policy and economic incentives to encourage private sector compliance with the prescribed best practices.

¹¹ Analysis developed as input to the Draft Second National Communication, August 2010.

¹² See minutes of private sector consultation meeting, points 3.iv and 3.v for an example of this.

- 9. There is a lack of technical capacity in ROM to convert climate variability risk management into practical technical interventions appropriate for each vulnerable site. Each coastal site is unique in terms of driving factors, rate of change, and range of technical options. Good coastal engineering skills are needed for proper assessment of each site and to design appropriate cost-effective interventions. The evidence to date suggests that standard "stop-gap" measures (such as revetments and seawalls in the dynamic beach zone, which induce local scour) are the routine approach in most cases of remedial beach work and have very limited life spans¹³. Capacity-development and application of best practices on-the-job (especially during design and implementation of the proposed coastal protection measures) are therefore very important, and will be addressed by the programme. These need to be aligned with development of new, comprehensive, and strategic policies and guidelines which will ensure that all future development in coastal areas has the maximum possible chance of resilience under the worst possible conditions.
- 10. Finally, as noted previously, the coastal zone of ROM is critically important to the economy of the country, in terms of domestic and international tourism, as well as fisheries. The tourism link is the main concern in the coastal adaptation strategy for the country, since so much revenue and so many jobs are at risk if beaches continue to erode. There are 90 public beaches around the island of Mauritius, with a total length of 26.6 km, making up 8% of the coastline (there are also public beaches on Rodrigues). These attract both domestic and international tourists. Excluding Rodrigues, as of June 2010, there are 104 registered hotels operational on the island of Mauritius, of which 86 are located immediately adjacent to beaches - these having 21,444 bedplaces, which represents 92.5% of the hotel guest capacity on the island of Mauritius¹⁴. Clearly, most tourists come to enjoy the beaches (34% of tourists are "repeaters" 15), and the market response in the hotel industry (building hotel capacity in proximity to beaches, although often misinformed as to climate change risks, and causing local problems of beach loss) reflects that. The beaches on the island of Mauritius are near capacity, in terms of visitor use. While new beaches cannot be created, existing ones can certainly be lost. One might argue, then, that the percentage of beach loss, due to climate change, could translate into a similar percentage reduction in the number of tourists, and a correlated loss of revenue and jobs in ROM. Estimates of costs of climate change and benefits of adaptation are explored further in Part II, Sections B and I, Table 1, paragraphs 31-38.
- 11. Figure 1 shows all the known coastal sites on the island of Mauritius which are presently vulnerable to the physical effects of climate change (sea level rise, storm surge/flooding, beach erosion). There are 21 beaches currently experiencing erosion (23% of the beaches on the island of Mauritius), many with accelerated rates in the last ten years. In addition, there are a further 22 sites on the island of Mauritius which have experienced surges and flooding in the recent past (there are additional sites on Rodrigues and Agalega). All sites have value to Mauritians and provide the location for their homes and means for their livelihoods. All need attention, with sound adaptation policies and measures that will make these coastal sites resilient and sustainable during the next period of climate change. The proposed programme is intended to start this process, with the implementation of coastal protection measures at three specific sites on the island of Mauritius (this is further explained in paragraph 20) which address the full range of climate-related problems at these sites, development of the enabling environment for ROM and knowledge dissemination and management for ROM. This approach will serve to build up the coastal adaptation "toolbox" that can be applied to all sites in the future,

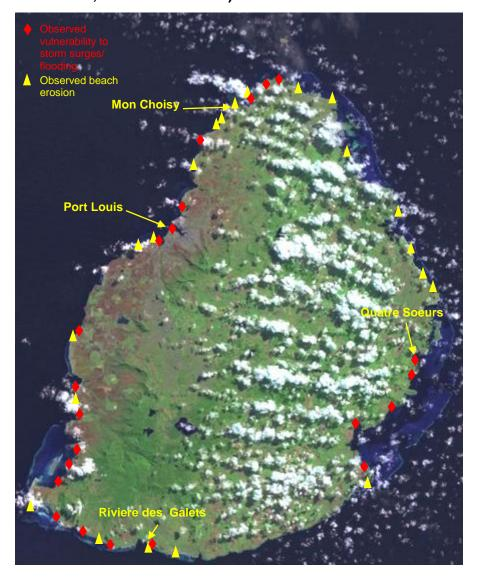
¹³ W.F. Baird and Associates Coastal Engineers. 2003. Study on Coastal Erosion in Mauritius. For Ministry of Environment.

¹⁴ Ministry of Tourism List of Hotels as at June 30, 2010.

¹⁵ Page, S. 1999. Tourism and Development: The Evidence from Mauritius, South Africa, and Zimbabwe.

with Government of Mauritius and private sector financing working together. ¹⁶ Capacity development of Government official will cover a range of ministries. Ministry of Environment is the lead agency to advise on coastal zone management, but for major developments a high level, multi-stakeholder Committee, chaired by a Senior Adviser from the Prime Minister's Office, steers development in the coastal zone, and certain other ministries are also mandated to develop infrastructure and develop guidelines in the coastal zone.

Figure 1. Vulnerable coastal areas on the island of Mauritius which require climate change adaptation measures over the next 10-20 years. Project sites marked (Mon Choisy, Quartre Soeurs, Riviere des Galets).



■ PROJECT / PROGRAMME OBJECTIVES:

List the main objectives of the project.

¹⁶ See minutes of private sector consultation meeting for confirmation of this.

- 12. The overall **goal** of the programme is to assist developing-country Parties to the Kyoto Protocol that are particularly vulnerable to the adverse effects of climate change in meeting the costs of concrete adaptation projects and programmes in order to implement climate-resilient measures. The **objective** of the programme (becoming evident by the end of the programme) will be *increased climate resilience of communities and livelihoods in coastal areas in Mauritius* (all islands), through the following programme components:
- application of adaptation measures to protect currently vulnerable coastal ecosystem and community features (at three priority sites on the island of Mauritius);
- development and implementation of an early warning system for incoming surge on ROM;
- training to promote compliance with climate-proofed planning, design, and location guidelines;
- policy mainstreaming; and,
- knowledge dissemination and management.
- 13. The programme structure, with approximately 82% on coastal protection measures; 11% on enabling environment (early warning, policy mainstreaming, training) and 7% on knowledge dissemination and management is believed to be the most effective and balanced way of realigning and initiating the coastal adaptation process in ROM, with a priority given to actual interventions that reduce coastal vulnerability.
- 14. The goal will be supported by achievement of the following **outcomes**:
- 1. Increased adaptive capacity within relevant development and natural resource sectors (short title = *Application of Adaptation Measures for Coastal Protection*).
- 2. Reduced exposure at national level to climate-related hazards and threats (short title = *Early Warning System*).
- 3. Strengthened institutional capacity to reduce risks associated with climate-induced socioeconomic and environmental losses (short title = *Training*).
- 4. Improved policies and regulations that promote and enforce resilience measures (short title = *Policy Mainstreaming*).
- 5. Effective capturing and dissemination of lessons from the applied activities in the programme (short title = *Knowledge Dissemination and Management*).

■ PROJECT / PROGRAMME COMPONENTS AND FINANCING:

Fill in the table presenting the relationships among project components, activities, expected concrete outputs, and the corresponding budgets. If necessary, please refer to the attached instructions for a detailed description of each term. For the case of a programme, individual components are likely to refer to specific subsets of stakeholders, regions and/or sectors that can be addressed through a set of well defined interventions / projects.

15. Programme components relate to the five main outcomes, and the outputs identified to achieve them. The outcomes deliver the programme objective. Outputs = deliverables produced by the activities. Details of outputs and activities and their rationale are provided in Part II, Section A, and the specific output budgets, summarized below, are explained in Part III, Section D: Results Framework.

PROGRAMME COMPONENTS	EXPECTED OUTCOMES	EXPECTED CONCRETE OUTPUTS	AMOUNT (US\$)
1. Application of adaptation measures for coastal protection. This component will address current climate change risks at three coastal sites (Mon Choisy, Riviere des Galets, Quatre Soeurs); these will be resolved	1 Increased adaptive capacity within relevant development and natural resource sectors	1.1 Detailed technical assessment of each site, with chronology of previous flood and erosion events and collection of nearshore oceanographic data, during "quiet" periods and "active" periods (one month each) to inform the design of the coastal protection measures at each of the three sites.	205,425
through design and application of coastal protection measures, using proven technologies (addressing beach erosion and flood		1.2 Technical design of coastal protection measures at each of three sites, with detailed costing.	119,650
risk from storm surges). It will also support monitoring of the link between coastal processes and climate		1.3 Vulnerable physical, natural and social assets strengthened in response to climate change.	5,755,650
change, to assess effectiveness of the coastal protection measures over time,		1.4 Analysis of data and development of recommendations on how the interventions can be adjusted for other vulnerable coastal locations in ROM.	109,000
		1.5 Monitoring programme designed to include suitable parameters, including beach width and slope; depth of adjacent lagoonal sediments; wave height, period, and run-up; direction of nearshore currents.	71,175
		1.6 A targeted coastal process/weather event monitoring system in place.	204,800 Total for #1 = US\$ 6,465,700
2. Early Warning System for incoming storm surge	2.—Reduced exposure at national level to climate-	2.1 Assessment report of the current sea state monitoring systems (Mauritius	33,155
This component will focus on development of an early warning system for incoming storm surge manned on a 24 hr/day basis, such that coastal communities in ROM are	related hazards and threats	Meteorological Services and Mauritius Oceanography Institute) including a definition of required critical parameters and operational requirements for an early warning system.	
able to safely evacuate		2.2 The early warning system	

main to feet one of a mar	Γ	in stellard and insulance arts of the	100,550
prior to future storm surge events.		installed and implemented (to link with existing early warning system for cyclones), with communication linkages established from the level of National Coast Guard at Headquarters down to the level of coastal communities.	Total for #2 = US\$ 133,705
3. Training. This component will promote compliance with climate-proofed planning, design, and location guidelines. Activities will ensure that all Government interventions in the coastal zone, designed to reduce erosion or address storm surge effects, incorporate site-specific features and measurably reduce the risk of flooding or the rate of erosion, and will put in place the capacity for ongoing replication of effective coastal adaptive measures by both the Government and private	3. Strengthened institutional capacity to reduce risks associated with climate-induced socioeconomic and environmental losses	3.1 "Handbook on Coastal Adaptation" packaged as training modules for coastal communities, relevant Government agencies, NGOs and CBOs, and private sector stakeholders (such as hotel operators); training sessions delivered on a regular basis over the course of the programme (at least twice annually), supported with regular training-of-trainers sessions with NGOs and CBOs. 3.2 Short course on Coastal Engineering designed and delivered (twice during programme period). 3.3 Specialized course on Cost-Benefit Analysis of coastal	164,600 134,600 94,825
sector.		adaptation measures designed and delivered (annually, over four years).	Total for #3 = US\$ 394,025
4. Policy Mainstreaming. This component will work to ensure that all policies, strategies, plans, and regulations are consistent in recognizing climate change impacts in the	4.—Improved policies and regulations that promote and enforce resilience	4.1 A National Coastal Zone Adaptation Strategy that addresses all perceived climate change risks in the coastal zone of ROM over at least the next 20 years, with recommendations for supporting policies and regulations.	144,350
coastal zone over the next 50 years and actively supporting adaptation to them. At the same time,		4.2 A set of recommendations on best technical and institutional adaptation practices suitable for the coastal zone of ROM.	46,025
opportunities and obligations with regard to management of the coastal zone will be clear for all stakeholders, including Government.		4.3 Creation of one "clearinghouse" for climate change oversight in the coastal zone of ROM (a unit or institution, or collection of individuals from various	72,825

		agencies, which is able to make	
		final decisions on the climate	
		appropriateness of future	
		development projects; also having a follow-up enforcement	
		capacity).	_
		4.4 Recommendations for new	86,850
		economic instruments.	Total for #4 = US\$ 350,050
5. Knowledge Dissemination and	5. Effective	5.1 Handbook, training	86,050
Management.	capturing and dissemination of	modules, and website content capturing best coastal	
a.ia.goo.iii	lessons from the	adaptation practices for the	
This component will facilitate more frequent	applied activities in the programme.	Mauritius context.	
and accessible public		5.2 Dissemination of lessons	131,100
information on climate change effects in the		learned from the programme	
coastal zone and		with coastal stakeholders in other locations in the southern	
appropriate interventions,		Indian Ocean.	
such that District and National Plans reflect			
perceived climate risks in		5.3 Interpretive signs and small-scale models of coastal	135,600
the coastal zone over the		processes designed and	
next 50 years and future		installed at each site, explaining	
private sector development will be		the science of climate change	
designed to minimize		and coastal processes (in lay	
climate risks in the		terms), so that the linkages between weather, stability of	
coastal zone.		coastal features, and adaptation	
		measures are clear.	
		5.4 Public awareness	125,550
		campaigns on climate change in	
		the coastal zone designed and delivered by outreach trainers,	
		involving the Mauritian media	
		(TV, radio, Internet).	
		5.5 Priority ranking of	83,050
		vulnerable coastal sites	
		established, to guide the order of future investment by the	
		Government of Mauritius and	
		the private sector.	Total for #5
		·	Total for #5 = 561,350
 Project Implementation – T Project/Programme Executi 			7,904,830 500,000
9. Total Project/Programme Cost			8,404,830
10. Project Cycle Management Fee charged by the Implementing Entity (8.5% of programme			714,410
cost)* Note 1 Amount of Financing Reque	stad		9,119,240
Amount of Financing Reque	อเ 		9,119,240

^{*}Note 1: On the request of the Government of Mauritius, the project will be implemented by UNDP using the MIE modality. UNDP is able to provide the following implementation services through its country office, regional and

headquarters networks: project identification, formulation, and appraisal; determination of execution modality and local capacity assessment of the national executing entity; briefing and de-briefing of project staff; oversight and monitoring of AF funds, including participation in project reviews; receipt, allocation and reporting to the AF Board of financial resources; thematic and technical capacity building and backstopping; support with knowledge transfer; policy advisory services; technical and quality assurance; and troubleshooting assistance to the national project staff. Further details on the types of specialized technical support services which may be provided are articulated in the table provided to the AFB Secretariat on 14 May 2010 (as annexed).

PROJECTED CALENDAR:

Indicate the dates of the following milestones for the proposed project/programme

MILESTONES	EXPECTED DATES
Start of Project/Programme Implementation	January, 2012
Mid-term Review	January, 2015
Project/Programme Closing	January, 2017
Terminal Evaluation	October, 2016

PART II: PROJECT / PROGRAMME JUSTIFICATION

- 1. Describe the project / programme components, particularly focusing on the concrete adaptation activities of the project, and how these activities contribute to climate resilience. For the case of a programme, show how the combination of individual projects will contribute to the overall increase in resilience.
 - 16. The programme will focus on development and application of approaches and tools for resolving specific vulnerability issues in the coastal zone of the island of Mauritius which are due to climate change. The overall approach is to work from the level of technical solutions at specific coastal sites to the policy and regulatory level, such that future replication of coastal adaptation measures will be catalyzed, supported by new policies, guidelines, and economic incentives, and coastal communities will be increasingly climate resilient and able to protect livelihoods that are tied directly to the integrity of the coastal zone on the island of Mauritius. The proposed coastal protection measures will provide direct benefits to up to 3,150 people whose jobs, houses, and families are currently threatened by coastal erosion, storm surges, and tidal flooding (see Section B, Table 1 below for details on vulnerable populations in the coastal zone, and Sections C, Table 2 for a discussion of the potential costs of not addressing climate change issues in the coastal zone). The programme will benefit ROM more widely in the implementation of outcomes related to early warning, training, policy mainstreaming and knowledge dissemination and management. Capacity development of Government official will cover a range of ministries. Ministry of Environment is the lead agency to advise on coastal zone management, but for major developments a high level, multi-stakeholder Committee, chaired by a Senior Adviser from the Prime Minister's Office, steers development in the coastal zone, and certain other ministries are also mandated to develop infrastructure and develop guidelines in the coastal zone. The contributions of each of the five programme outcomes to development of climate resilience in the coastal zone of the island of Mauritius are described below.

- 17. **Outcome** 1: Increased adaptive capacity within relevant development and natural resource sectors (short title = *Application of Adaptation Measures for Coastal Protection*).
- 18. Note that site selection criteria were used to identify the most appropriate coastal sites for the coastal protection measures. These criteria included:
 - clearly observed/measured changes at the site due to climate change effects in the coastal zone:
 - perceived increase in the rate of change and degree of vulnerability in the last 10 years, relative to other sites (therefore increasing concern);
 - evident risk of loss of human lives;
 - evident risk of damage to housing and infrastructure;
 - possibility of disruption of, or constraints to, normal quality of life and peace of mind, due to ongoing risks;
 - risk of loss of jobs due to unrestrained changes at the coastal site;
 - cost-effective coastal protection measures are available to address all perceived risks at the specific site;
 - the site is representative, in terms of changes in coastal processes due to SLR, storm surge/flooding, and wave incidence; therefore coastal protection measures at the site will have a high degree of replicability.
- 19. The known vulnerable coastal sites (see Figure 1) were then examined with these criteria in mind. Group consensus (Government and programme stakeholders) indicated that Riviere des Galets (south coast), Mon Choisy (northwest coast), and Quatre Soeurs (east coast as a typical example of a site subject to frequent tidal flooding should be the targets for the coastal protection measures. There are certainly vulnerable coastal sites on Rodrigues and Agalega, but the requirement for practicality restricts the programme to the island of Mauritius at this time. Vulnerable sites on Rodrigues and Agalega will be addressed during the planned replication, in which Government of Mauritius and private sector funding will be used.

Submerged structures have been proposed for Riviere des Galets and Mon Choisy on the basis of Preliminary Reports and studies carried out in Mauritius, e.g. Baird's Report, EIA reports, amongst others. The main objective of the proposed submerged structures is to attenuate of waves, and cause wave wrapping and sediment deposition on the shoreward side of the structures, which in turn will reduce the rate of erosion of the adjacent beaches and shoreline at Mon Choisy and Riviere des Galets, respectively. The current situation at both sites is one of exposure to incoming waves and swell, due to lack of protective natural structures such as coral patches and ongoing widening of cuts in the barrier reef. This situation causes scour of the nearshore and lagoon habitats (with the incidence of high energy waves, especially during storm events). This in itself reduces the rugosity (surface area to volume) of the lagoon and nearshore habitats, due to suppression of seagrass and coral development (a higher than normal frequency of extreme wave events causes ongoing habitat stress and suppression of biodiversity). As a result, these areas are expected to show a lower biodiversity than one would normally expect in such nearshore habitats (high biodiversity, related to coral patches and seagrass beds, is evident in protected lagoons throughout Mauritius, ones that do not experience much incidence of swells and waves).

In the first instance, then, reduction of wave energy and an increase in rugosity, due to natural establishment of corals and patches of seagrass on the landward side of the submerged structures, will produce environmental benefits (improved lagoonal and nearshore habitat, with

resultant increased biodiversity), which in turn will provide nursery habitat for species of economic importance.

In the second instance, the structures themselves will provide hard substrate which will accommodate development of coral colonies, especially on the landward side of the structures. This will stimulate an increase in biodiversity in the immediate vicinity of the structures. In addition, the interstices of the structures (holes in the structure, the size of which can be selected during the design phase to optimize colonization by fish and various invertebrates) will provide additional habitat, which will produce additional environmental and economic benefits.

20. Outcome 1 will involve:

Preparatory work, which will involve a detailed technical assessment of each site, with a chronology of previous flood and erosion events and collection of nearshore oceanographic data, during "quiet" periods and "active" periods (one month each) to inform the design of the technical interventions at each of the three sites (Mon Choisy beach erosion; Riviere des Galets - vulnerable to storm surge and erosion; and Quatre Soeurs – frequent flooding during high tides). This preparatory work will involve further sites visits, examination of the scientific data collected to date, and consultation with the communities and stakeholders. All previous known "events" at each site will be carefully documented, so that a chronology can be built up to help in design of technical interventions at each site. The nearshore oceanographic baseline programme at each site will determine prevailing wave incidence direction, wave height and period, tidal range, nearshore currents, and beach/shoreline type, width, and slope, as well as correlating weather conditions. These data will then be used to design the most appropriate and cost-effective technical interventions to resolve the climate change issues at each site and prevent further losses. The criteria used to choose the most appropriate structure will include environmental and ecological, economic and social factors. The option selected would be expected to contribute towards enhancing the marine environment, livelihoods of the local population, including vulnerable groups such as fishermen in the area in question. The proposed coastal protection measures will take into consideration the navigational importance of traditional passes through the reefs present at the programme sites, used by craft of the National Coast Guard, pleasure craft and fishing boats operating in those areas. An evaluation of the potential impacts on the navigational freedom of the craft will be undertaken.

- Design of coastal protection measures, which will include:
 - detached offshore submerged wave attenuation structures (sloped rock mounds) to induce sediment retention and accumulation (Mon Choisy) and to deflect erosive waves away from a failing gabion revetment (Riviere des Galets);
 - planting of mangroves (these may be considered in association with the wave attenuation devices at Mon Choisy, to contribute to sediment accumulation, and in the area off Quatre Soeurs to reduce wave energy at the shore);
 - planting of beach crest vegetation, to consolidate sediments there (Mon Choisy and Riviere des Galets);
 - o re-constructing public buildings at risk on stilts (Quatre Soeurs);
 - o repair and re-sloping of the seawall (Riviere des Galets);

- o sealing the wave-overtopping wall (Riviere des Galets); and,
- development of a drainage scheme for the backshore, to re-direct surge flood water and wave-overtopping water from the village (where it is currently trapped) to the back of the bay (Riviere des Galets).
- Construction of the coastal protection measures.
- Monitoring of the effectiveness of the interventions at each site. The coastal monitoring programme will be designed with observable and measurable parameters which will be most appropriate for determining functional linkages between weather events and coastal condition (for example, beach width and slope; depth of adjacent lagoonal sediments; wave height, period, and run-up; direction of nearshore currents, etc.) The coastal monitoring programme will involve installation of secure video cameras for beach surveillance and reef observation during storm events and "normal" events, to serve as controls (these cameras will be run only during the selected periods, and then will be downloaded for analysis), and follow-up field measurements for the parameters noted above after each weather event. Analysis of data and development of recommendations on how the interventions can be adjusted for other vulnerable coastal locations in ROM. Lessons learned from the implementation of the coastal protection measures will be incorporated into both the guidelines and training materials described in Outcomes 3 and 4.

Environmental monitoring to help ascertain the extent to which the coastal protection measures enhance the development of new marine habitat (coral patches and seagrass beds) adjacent to the submerged structures and in the nearshore areas between the structures and the shore will also be undertaken. This monitoring should include transects adjacent to each structure, along which the development of seagrass and coral, and associated molluscs and fish, can be enumerated (perhaps 4x per year, over 3-4 years). The transect methodology is well-developed, and Mauritian institutions (Department of Fisheries and the University of Mauritius) have considerable experience using this methodology to establish the extent of marine habitat health and biodiversity in various research locations around Mauritius.

The proposed transects would provide both temporal and spatial information indicating the influence of the submerged structures and associated coastal protection on the integrity of marine habitats in the project areas. In addition to the proposed transects, satellite images can be examined annually to determine changes in the whole lagoon system at Mon Choisy and in the nearshore areas at Riviere des Galets, to provide a broader understanding of nearshore ecosystem dynamics in each project location, and the influence of coastal protection on them.

The coastal monitoring programme will be part of an Environment Management Plan (EMP), as required by local legislation. In conformity with the First Schedule (Part B) of the Environment Protection Act 2002, such integrated coastal protection works would require an EIA. Additionally, according to the Section 18 (2) (1) of the Environment Protection Act 2002, the EIA report shall contain an environmental monitoring plan (EMP). The EMP captures issues such as monitoring to be done in the project and neighboring areas in terms of physico-chemical, ecological, socio-economical, geomorphology of the beach, amongst others.

The Environment Protection Act 2002 also provides for the post-EIA monitoring. An Inter-ministerial Committee, comprising relevant stakeholders, such as the Ministry of Environment & SD, Ministry of Housing and Lands, Ministry of Fisheries and Rodrigues, local authorities and others take part in the monitoring of the project and report to the Committee. Beach profile surveys and topographical surveys will be carried out by the surveyors of the Ministry of Housing and Lands on an annual basis or at such other frequency that may be required. The sites will be monitored before, during and after the works (to track the recovery of the ecosystem).

21. **Outcome 2:** Reduced exposure at national level to climate-related hazards and threats (short title = *Early Warning System*).

22. This will involve:

- Assessment of the current sea state monitoring systems (Mauritius Meteorological Services and Mauritius Oceanography Institute) and definition of the required critical parameters and operational requirements for an early warning system. This will involve examination of the current real-time sea surface altimeter (satellite) monitoring system operating at the Mauritius Oceanography Institute, including the degree of resolution of areal data and vertical differentials for sea level, and examination of the operation and effectiveness of the Mauritius Meteorological Services weather and sea state warning systems. Given the previous experiences with storm surges on the south coast (with wave velocities of 50 km/hour), a warning circumference around each island in ROM will be defined, such that coastal communities have at least three hours warning of possible incoming surges (so, incidence of abnormal waves through a circumference at least 150-200 km from the coast (for each of Mauritius, Rodrigues, and Agalega). The critical wave height differential (difference between long-term average wave heights and storm induced swells), whether 3, 4, 5 metres or more, will be determined.
- Installation and implementation of the early warning system (to link with existing early warning system for cyclones), with communication linkages established from the level of National Coast Guard at Headquarters down to the level of coastal communities, so that in future all vulnerable communities can safely evacuate in the event of a storm surge. This will involve the real-time altimeter data being set with an alarm (visual and auditory) that is triggered by the defined wave/swell incidence across the safety circumference. The most effective methods for observation of the alarm and subsequent transmittal through the current community services and emergency response mechanisms to potentially affected coastal communities will then be improved. Linkages between the MMS services and MOI data collection will be examined and optimized, and staff requirements for 24-hour/day monitoring will be addressed through the programme.
- The National Disaster Committee, currently operational (with a defined membership and terms of reference), is the main mechanism for rationalizing and creating functional links between the exiting cyclone early warning system, which is managed by the Mauritius Meteorological Services, and the proposed storm surge EWS. Once the specific inputs from both the MMS and and Mauritius Oceanography Institute are defined during the first phase of the sub-project (assessment of current sea state and storm warning systems), the day-to-day operations and responsibilities of the two key organizations (MMS and MOI) will be clearly designated and then managed through the National Disaster Committee.
- 23. **Outcome 3:** Strengthened institutional capacity to reduce risks associated with climate-induced socioeconomic and environmental losses (short title = *Training*).

24. This will involve:

¹⁸ The current Early Warning System (EWS) is well known for dealing with cyclones. The Meteorological Services rely on observation systems in Mauritius and collaboration with sister organizations. The same process is used in case of surges, tsunamis and flash floods. However, there is a need for improvement in the EWS to cater for sea surges which affects the coastal communities in the southern and western part of Mauritius. The disaster risk reduction component will need to be improved. This proposal could also consider improving the application of EWS.

- Programme lessons will be documented in a "Handbook on Coastal Adaptation", through collaboration of Government agencies and NGOs, to clearly inform best practices for climate resilience in the ROM coastal zone, including ecosystem-based approaches. The Handbook will then be used as a training module for coastal communities, relevant Government agencies, and private sector stakeholders (such as hotel operators). These training sessions will be delivered on a regular basis over the course of the programme, and the training content and delivery methods adjusted accordingly. The training will focus on the science of climate change in the coastal zone, vulnerabilities, stakeholder obligations (regulatory requirements), and the range of technical options for improving climate resilience, including ecosystem-based approaches. Any developing economic instruments, and the positive implications for coastal stakeholders, will also receive attention. Courses for coastal communities will be tailored to the needs, interests, and absorptive capacity of individual communities. These courses will be delivered through trainers who have been trained as outreach facilitators and who will then accompany the communities in the awareness raising process.
- Development and delivery of a short-course on coastal engineering, in which the range of technical options for beach and infrastructure protection under varying weather/climate conditions is explored. These should include ecosystem-based approaches. This course will be developed in partnership with the University of Mauritius and will be delivered to any engineers in the Government and private sector who are interested (engineers in ROM will be polled for prospective interest, through their associations; the course will also be open to any other interested individuals, including Government and private sector). The options for eventual certification and course cost-recovery will be examined.
- Development and delivery of a specialized course on cost-benefit analysis for coastal adaptation projects (for Government and private sector individuals).
- 25. **Outcome 4:** Improved policies and regulations that promote and enforce resilience measures (short title = *Policy Mainstreaming*).

26. This will involve:

- Determination of a National Coastal Zone Adaptation Strategy that addresses all perceived climate change risks in the coastal zone of ROM over at least the next 20 years, with recommendations for supporting policies and regulations. Activities in relation to this output will include:
- Review of all GoM strategies and policies, with a climate change "filter", using a strategic
 environmental assessment approach, to determine Government jurisdiction, future vision,
 and development priorities in the coastal zone which have a bearing on management of
 climate change risks. This will include review of the District Outline Schemes, the Tourism
 Development Plan, and other such documents that set targets and locations for
 development in the coastal zone. EIA guidelines with respect to coastal protection and
 rehabilitation works will be developed.
- These will then be compared to the coastal habitat and coastal vulnerability maps that have been produced to date to determine where future development is at most risk from the effects of climate change on coastal processes (producing a spatial-temporal development/vulnerability map) that can then be used to set development capacity limits (number of buildings/people per unit area) in each vulnerable area and guidelines for future climate-resilient construction (location, design, resistance to waves and surges, energy and water conservation features, etc.), as well as recommendations for retro-fitting existing infrastructure to improve climate resilience.

- These location-specific results will then be extrapolated back up to the level of strategies, policies, and regulations, to determine what changes need to be made at that level to accommodate the practical climate resilient development measures coming from this exercise.
- A set of recommendations will be developed on the best technical and institutional adaptation practices suitable for the coastal zones of ROM, based on a review of international best practice in coastal zone management which addresses climate change. This will include examination of technical interventions in coastal areas (that are relevant to ROM habitats), institutional structures and processes, regulations, and economic incentives for encouraging public and private sector compliance with recommended best practice for climate resilience in coastal areas.
- Creation of one "clearinghouse" for climate change oversight in the coastal zone; a unit or institution (or collection of individuals from various agencies) which is able to make final decisions on the climate appropriateness of future development projects, and also having a follow-up enforcement capacity. This would be supported by an institutional assessment to determine the most effective institutional arrangement.
- Recommendations for development of new economic instruments will be developed based on an examination of options for economic instruments that will increase the compliance of private sector developers with the new policies and guidelines that are intended to improve climate resilience in the coastal zone. This will include review of the current options (such as the CSR (Corporate Social Responsibility) Fund and the Environment Protection Fee, among others) to determine their appropriateness for increase the direction of funds to coastal adaptation projects. The practicality and implications of other innovations will be examined. The examination of best practice noted above will also inform this activity. Recommendations for development of new economic instruments will be made, For instance, new developers, who may profit from the interventions made under this programme and any other similar interventions by Government, may be required to contribute towards the benefits derived from preserving the ecosystem services provided.
- 27. **Outcome 5:** Effective capturing and dissemination of lessons from the applied activities in the programme, (short title = *Knowledge Dissemination and Management*).

28. This will involve:

- Developing the Handbook, training modules, and website content to include the best coastal
 adaptation practices for the ROM context, including ecosystem-based approaches. This will
 involve extraction of lessons learned from the other Programmes and packaging them
 accordingly in the various training deliverables, as well as their formatting for various
 science and policy networks (including ALM).
- Dissemination of lessons learned from the programme with coastal stakeholders in other locations in the southern Indian Ocean.
- Development of the coastal protection measures as "visitor" destinations (tourists, scientists, the general public, students, etc.). Interpretive signs and small-scale models of coastal processes will be designed and installed at each site, explaining the science of climate change and coastal processes (in lay terms), so that the linkages between weather, stability of coastal features, and adaptation measures are clear.
- Design and delivery of general public awareness campaigns on climate change in the coastal zone, involving the Mauritian media (TV, radio, Internet).

- Development of a list of vulnerable sites and future coastal adaptation measures, with priority ranking established, for guiding the order of future investment by the Government of Mauritius and the private sector.
- **2.** Describe how the project / programme provides economic, social and environmental benefits, with particular reference to the most vulnerable communities.
 - 29. In examining the economic and social implications of "doing nothing" in the coastal zone (not addressing climate change impacts the assumed baseline), the potential accumulated costs of allowing further attrition of coastal resources and livelihoods due to ongoing erosion, storm surges, and frequent tidal flooding (and at an increasing rate in the future) were determined and expressed in 2010 terms (see Table 1). This analysis serves several purposes:
 - it allows comparison of the expected full cost of adaptation in the coastal zone with the future cumulative value of lost environmental services, jobs, infrastructure, and security and peace of mind (assuming no interventions), to justify the overall investment, to which the proposed programme makes the initial contribution (examined further in Section I); and,
 - the corollary: it sharpens the focus on who exactly will benefit from climate change adaptation in the coastal zone and sets a monetary value to those benefits and beneficiaries over the next 50 years, which helps set priorities for interventions and determine the net return for the overall investment that the Government of Mauritius will make (over the next 10-20 years), which the programme will catalyze and subsequently facilitate (discussed immediately below).
 - 30. Most of the proposed programme has direct application to coastal zone issues on the island of Mauritius (although eventual replication of technical interventions can be applied to all islands). The key process in this analysis is therefore determining who exactly is affected at vulnerable coastal sites in on the island of Mauritius, what their relationship is to the coastal features and processes under threat, and then determining the value of what will be lost, from the perspective of those who are vulnerable (therefore the value of benefits, if climate resilience is developed and coastal vulnerability is reduced or eliminated). The analysis focuses on beach erosion, storm surges and tidal flooding, as the proposed programme will address these issues directly and provide social, economic, and environmental benefits accordingly. The key benefits are summarized in Table 1 and examined in further detail below (paragraphs 31 to 38, paragraph 54; key data in bold), with explanations of the assumptions and analytical process provided. As noted above, the analysis is based on data for the island of Mauritius, but with eventual replication of proven technical approaches throughout all the islands in ROM, the value of key benefits throughout all of ROM would be higher than amounts noted in Table 1.

Table 1. Summary of key benefits of the proposed programme.

Table 1. Summary of key benefits of the proposed programme.					
Benefits	Programme (over 5 years)	Extrapolated to island of Mauritius (to 2060)*	'Do Nothing' Losses (Island of Mauritius, to 2060)*		
Social Benefits	Direct beneficiaries at coastal sites: Mon Choisy: 1,500-2,000 people involved in the beach tourism trade, including their dependents (job security and maintenance of current quality of life, as the beach is maintained). Riviere des Galets: 100-150 people (no risk from surge flooding; peace of mind, conducive to re-investment in the community; maintenance of current livelihoods). Quatre Soeurs: 1,000 people (refuge from frequent flooding; clear options for protection of coastal infrastructure). Private sector and general public compliance with recommended coastal adaptation measures, leading to protection of coastal assets. Security of all coastal communities (minimal risk of surge flooding due to the early warning system). Plans for coastal development, addressing climate change issues, will ensure safety and sustainability of communities in the future (starting within the timeframe of the programme), supported with new policies, regulations, and economic instruments.	For all vulnerable beach sites (with ongoing erosion, of which there are 21), more than 13,000 people who are employed in the beach tourism trade (including their dependents) will have security of jobs, maintenance of quality of life, and will be able to live in proximity to their jobs. Coastal communities throughout the island of Mauritius, currently vulnerable to storm surges (with an estimated total population of more than 3,400), will benefit from the security of the early warning system as well as the adaptation of infrastructure and coastal defenses to prevent flooding due to surges.	As sea level rises and storm surge frequency increases, there will be increasing vulnerability and a sense of insecurity in coastal areas throughout the island of Mauritius, which will lead to fear and anxiety during storms, loss of community cohesiveness, and a general decay in the social fabric of coastal communities. Deterioration of the beach tourism sector will lead to about 10% of the population being displaced and unemployed, or forced to integrate into other parts of the economy, assuming the alternatives are there and can absorb these people.		
Economic Benefits	Coastal degradation and vulnerabilities at each of the three sites arrested, meaning: • no further erosion at Mon Choisy (beach accretion of 2 metres over 3 years); • no surge flooding and no further shore erosion at Riviere des Galets; and, • no flooding of coastal public buildings at Quatre Soeurs Mon Choisy: an investment of US\$ 2 million, will have a return of US\$ 128 million (in 2010 dollars), which is the accumulated beach tourism revenue over the next 50 years which can be	Replication of coastal adaptation measures developed in the programme to deal with beach erosion will sustain all vulnerable beaches (currently 23% of total number of beaches) and prevent a loss of US\$ 2.55 billion in tourism revenue over the next 50 years that is directly related to the viability of beaches.	With regard to economic losses, these are the corollary of the benefits noted to the left: if no action is taken, then the total cost to the island of Mauritius economy, which would have to be made by other sources of revenue, would be US\$ 3.362 billion over 50 years, which is a		

Benefits	Programme (over 5 years)	Extrapolated to	'Do Nothing'
		island of Mauritius (to	Losses (Island of
		2060)*	Mauritius, to 2060)*
	attributed directly to the viability of	Reinforcement of	composite of loss of
	Mon Choisy beach.	coastal infrastructure	beach tourism
		and development of	revenue (\$2.55
	Riviere des Galets: , an of US\$ 2.8	coastal defenses will	billion), the cost of
	million is only 30% of the potential cost (US\$ 9.3 million) associated	save US\$ 0.5 billion in infrastructure repair	making repairs to coastal
	with moving the community to a	costs over 50 years.	infrastructure and
	safer location at a "green-field" site		buildings (\$0.5
	in a similar coastal area.	If vulnerable coastal	billion), and the cost
		communities are	of re-locating
	Quatre Soeurs: an investment of	shielded from storm	communities which
	US\$ 0.8 million will create a community sanctuary from frequent	surges, the total cost of re-establishing	are exposed to storm surges and
	flooding and demonstrate	(moving) these	frequent flooding
	infrastructure alternatives to	communities (more	(\$312 million).
	minimize flooding risk in the future	than 3,400 people) -	
	(difficult, however, to monetize).	US\$ 312 million – can	At the level of
	All new coastal infrastructure and	be avoided. If nothing were done, these	communities, economic losses
	buildings in coastal areas (built	vulnerable coastal	include disruption of
	within the timeframe of the	communities and their	livelihoods, loss of
	programme) will have a much	associated livelihoods	income, loss of
	reduced risk of damage from surges	would diminish over	investment in
	and erosion, which will save	time, with loss of	vulnerable coastal
	considerable amounts of money which would otherwise go towards	economic productivity in coastal areas.	areas, and loss of goods due to sea
	maintenance and repairs.	iii coastai areas.	water
		All new coastal	contamination,
		infrastructure and	
		buildings developed	
		over the next 50 years will have reduced	
		maintenance and	
		repair costs, as climate	
		resilience will be an	
		integral part of their	
		design and location,	
		saving significant amounts of money that	
		can be re-directed to	
		other parts of the	
		Mauritian economy.	NAP d
Environmental	Coastal degradation and vulnerabilities at each of the three sites arrested,	Assuming a full	Without any
Benefits	meaning:	replication of the protection measures	interventions to replace the wave
	no further erosion at Mon Choisy	for beach erosion, the	attenuation function
	(beach accretion of 2 metres over 3 years);	ecosystem services	of coral reefs, there
	no surge flooding and no further	currently provided by	will be an
	shore erosion at Riviere des Galets;	coral reefs (albeit with	accelerated
	and,	declining effectiveness), will be	deterioration of the quality of lagoons,
	 no flooding of coastal public buildings at Quatre Soeurs. 	replaced with intra-	loss of biodiversity
	at Quatre Soeurs.	Topiacea with littla-	1033 OF DIOUIVEISILY

Benefits	Programme (over 5 years)	Extrapolated to island of Mauritius (to 2060)*	'Do Nothing' Losses (Island of Mauritius, to 2060)*
		lagoonal wave attenuation structures that will allow the lagoons, beaches, and backshore areas to stabilize in dynamic equilibrium with rising sea levels.	there, accelerated beach erosion, and development of barren backshore areas.

^{*}for the purpose of analysis, Mauritius in this case is just the island; all values expressed in 2010 prices.

- 31. The island of Mauritius has remained quite competitive globally in maintaining and growing the beach tourism sector (for example, the number of tourists arriving on the island of Mauritius in the first six months of 2010 was 6.2% higher than the same period in 2009, and tourism revenues were 8.5% higher ¹⁹). The estimate for tourist arrivals for all of 2010 is 915,000 (compared to the peak of 930,456 in 2008), creating expected gross revenues of US\$ 1.286 billion (they were US\$ 1.397 billion in 2008), contributing about 10.4-11.6% to GDP. The estimated "leakage" of this revenue is 24% (this is money that goes offshore, to pay for imports to the island of Mauritius related to tourism supplies, such as food, beverages, etc.; retained foreign exchange is therefore 76%, meaning \$0.98 billion remains in the island of Mauritius economy²⁰). There is a Government plan to boost tourism to 2 million arrivals per year over the next five years, although this will further crowd the beaches. Part of this strategy is to offset the decline in revenue from the sugar industry and the export processing zone.
- 32. In 2008, 28,753 Mauritians were employed directly in the tourism industry (in hotel, restaurant, travel, and tourism businesses with more than ten people). Correcting for the inclusion of other spinoff businesses, such as vendors, and also for businesses with less than ten employees, the total of number of people directly employed in tourism may be 50,000-60,000, or about 10% of the available labour force in 2008²¹. The average wage per person for this sector (average of the tertiary sector, or service sector overall) is US\$ 5,700/year, suggesting that tourism accounts for more than US\$ 300 million in local wages.
- 33. Thus, the value of sustained beaches on the island of Mauritius is in the order of US\$ 0.91 billion/year (in 2010 terms, assuming 92.5% of tourists are in the beach hotels), with up to 60,000 people directly employed (included in the retained revenues noted immediately above); furthermore, their dependents benefit, such that possibly 10% of the population of the island of Mauritius (about 120,000 people) has some fairly direct link to tourism. This figure (US\$ 0.91 billion/year) does not include possible increases in tourism in the future. We can now translate the observed and possible future vulnerability of the beaches on the island of Mauritius into a "cost of doing nothing", which is essentially the baseline as of now, since physical works to date have *not* reduced beach erosion rates (due to inappropriate technical designs).
- 34. As noted in paragraph 11, 23% of the beaches on the island of Mauritius are at risk. It can be assumed that over the next 50 years half of these beaches will be lost to the point of not

¹⁹ Mauritius Central Statistics Office. International Travel and Tourism – First Semester 2010.

²⁰ Page, S. 1999. Tourism and Development: The Evidence from Mauritius, South Africa, and Zimbabwe.

²¹ Ibid, 1999, and CSO, 2009: Labour force, employment, and unemployment, based on the results of the continuous multipurpose household survey – year 2009; note the total population of Mauritius in December 2009 was 1.277 million.

supporting visitors, if there is no intervention (this is realistic, given some observed erosion rates of 1-2 metres per year at beaches which are only 10-15 metres wide, and more during storm events). Thus, 11% of the tourist draws on the island of Mauritius will be lost, progressively over time, as alternative sites for beach tourists do not present themselves. If we take the cumulative 50-year value of beach tourism (US\$ 45.5 billion, assuming no increase in tourist numbers from 2010, to be conservative), then the revenue loss per year will range from US\$ 2 million in 2011 to US\$ 100 million/year in 2060 (in 2010 terms), assuming a constant rate of beach erosion²². A more likely case is that the erosion rate will continue to accelerate, and the beach losses will occur sooner, rather than later, with the source of the beach sediments (the lagoonal sediments, which are quite shallow, uniquely so on the island of Mauritius) no longer providing a sink and buffer, as these sediments get pumped beyond the reef, and lost from the littoral system during increasingly intense storm events²³.

35. With this scenario, the accumulated loss in beach tourism revenue over the next 50 years could be **US\$ 2.55 billion** (a conservative estimate in 2010 terms)²⁴. Expressed in human terms, over 13,000 people who have some direct or indirect connection to the beach tourism industry (assuming a constant 2010 employment scenario and the arguments noted above) would have no income, and would therefore become liabilities of the state, which would be a net cost, in addition to the lost revenues and the loss of taxes on those revenues. The programme, in designing and implementing effective measures to stop beach erosion (simulating the function of coral reefs with submerged wave attenuation structures), even with sea level rise and increasing storm incidence, will provide, initially, direct benefits to up to 2,000 people who have a work association with Mon Choisy. Furthermore, if the technical measures developed by the programme, supported with new policies and regulations, are eventually replicated throughout the island of Mauritius, there will be additional benefits (such as job security, proximity to livelihoods maintained, community cohesiveness, etc.) to over 13,000 people (and their dependents) who have a job vulnerability associated with climate change effects in the coastal zone. The programme will therefore help to protect substantial national revenues that bring benefits to all Mauritians (through reinvestment in infrastructure, jobs, and Government services).

36. In addition to the risk of physical loss of beaches, infrastructure that is immediately adjacent to the dynamic beach zone is at risk, and there is clear evidence of this risk in some areas, with seawalls collapsing and erosion of roadbeds, especially after storms. The maintenance of beaches is critically important as a first line of defense for coastal infrastructure, and the interventions in the proposed programme will demonstrate the most effective approaches in this regard. In addition, all future design and construction of coastal infrastructure in ROM will be informed by the guidelines developed in the programme, which will help reduce or eliminate future infrastructure losses in the coastal zone. For example, assessment of the potential cost of repairs to coastal roads on the island of Mauritius damaged by wave incidence and erosion during a 4-metre wave run-up storm indicates US\$ 20 million²⁵ could be saved during each storm, if present coastal infrastructure were protected and if all future coastal infrastructure were properly designed and located for climate resilience (using the guidelines to be developed in the programme). Assuming one such storm every two years over the next 50 years (based on

21

²² Assuming a constant erosion rate, that leads to a loss of half of the 21 vulnerable beaches by 2060, with the total revenue loss due to the absence of these beaches being US\$100 million/year (11% of the US\$ 0.91 billion/year that derives from beach tourism revenue), then Year 1 revenue loss due to beach erosion is US\$ 2 million, Year 2 loss is US\$ 4 million, etc. up to Year 50 at US\$ 100 million.

²³ W.F. Baird and Associates Coastal Engineers. 2003. Study on Coastal Erosion in Mauritius. For Ministry of Environment.

This is the accumulated total expressed in Footnote 17: i.e., US\$ 2 million + US\$ 4 million + Year 3 to Year 50 = US\$ 2.55 billion.

²⁵ Unpublished data in the draft Second National Communication.

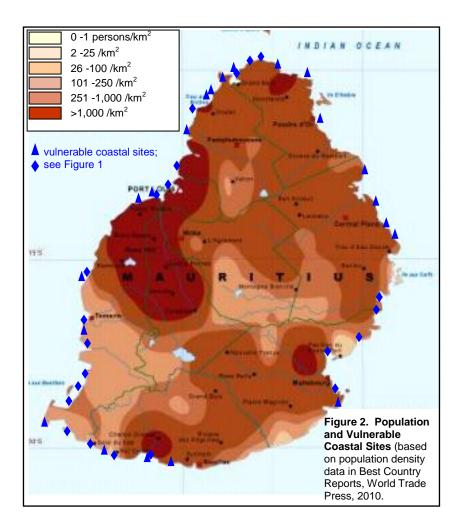
current MMS data), then **US\$ 0.5 billion** in infrastructure repair costs (again assuming 2010 constant costs and constant risk over 50 years) could be precluded with appropriate climate resilient coastal infrastructure. This is a benefit to all Mauritians, who use the coastal infrastructure, and allows re-direction of these funds to investments and services with a higher return.

37. Figure 2 shows the relationship between the location of vulnerable coastal sites and the population on the island of Mauritius. This map is used to determine how many people are currently at risk from storm surges and tidal flooding. The surge risk modeling for Baie du Tombeau²⁶ and the surge event in May 2007 in Riviere des Galets²⁷ were used to determine a typical surge-flooded area for a sustained one-metre surge in areas that are vulnerable (assumed to be, on average, 0.25 km² at each surge-prone site). When overlain with the population density data, and assuming standard building occupancy patterns, it can be assumed that over **3,400 people** in about 1,100 buildings (houses, businesses, public buildings) are currently at risk from storm surges (this number will increase over time, due to natural population growth). These people have suffered (and will possibly again in the future) the consequences of surge flooding, including: loss of goods due to seawater contamination; fear and anxiety during storms; inhibition of investment in local communities; disruption of livelihoods; damage to buildings; and potential risk of loss of life. For these people, the alternatives include relocation, which is both expensive and logistically challenging²⁸, or developing the necessary coastal protection structures, which together with the early warning system, would allow these communities to continue to live in proximity to their livelihoods, with a sense of security.

²⁶ Unpublished data in the draft Second National Communication.

²⁷ Ministry of Environment and National Development Unit. Coastal Protection Works at Riviere des Galets. 2009.

²⁸ With a current coastal property value of US\$ 0.5 million/acre²⁸ (equivalent to 0.4 hectares); a building-to-land ratio of 20%; an average of 4.7 people per house; 50% additional number of buildings evident in businesses and public buildings; an average house area of 130 square metres²⁸; construction costs of US\$ 700/m²; 40% additional for road, infrastructure, and service connections (assuming "green-field" development); and, 10% for transaction and transportation costs (all these figures being conservative, for a robust estimate), then the total cost of re-establishing all people who are vulnerable, in 2010, to storm surges is US\$ 312 million (assuming practical alternative coastal sites could be found and developed).



- 38. Assuming full replication of coastal adaptation measures over the next 10-20 years in the island of Mauritius, the total of revenue, jobs, and maintenance/repair costs saved over 50 years, and the avoidance of expensive alternatives (such as moving whole communities), in 2010 terms is **US\$ 3.362 billion**. Note that these relate only to coastal erosion and flooding from surges and tides; the programme does not address changes in coastal fisheries or freshwater availability in coastal areas. The US\$ 3.362 billion can be seen as the cost of doing nothing (the baseline) in the island of Mauritius. As long as the eventual total cost of full replication of coastal adaptation measures is less than this, then investment in climate resilience in the coastal zone on the island of Mauritius (and, in addition, the other islands) can be seen as an *effective* investment, with a sound return and extensive social benefits (this is examined further in Section C and I below).
- **3.** Describe or provide an analysis of the cost-effectiveness of the proposed project / programme.
 - 39. The main principle of the programme is develop practical experience with coastal adaptation measures to ensure that all vulnerable coastal sites and communities in ROM (all islands) can be made climate resilient over the next 10-20 years. The proposed programme is

23

considered as a **key catalytic investment**, to set the course of action in the right direction²⁹. There is substantial physical evidence that neglect of coastal vulnerabilities in the past and the *ad hoc* responses to site-specific problems have made matters worse: erosion rates have in fact accelerated at beaches which have received some attention (therefore, a waste of Government and private funds), and storm surge and erosion risks to coastal infrastructure have increased. The main concern is this apparent (and measured) increased rate of coastal degradation and the clear linkages between it and sea level rise, increased frequency of storm surges, and declining reef function; an alarming situation that needs attention. So, the question is whether or not the proposed programme is addressing this problem correctly and in a cost-effective manner.

40. The proposed programme budget will support the acquisition of the best technical expertise to help implement, with the full involvement of coastal stakeholders, coastal protection measures and supporting capacity development that will guide all future coastal adaptation in ROM. All Government staff involvement in the programme will be an "in-kind" contribution. The private sector indicated willingness to collaborate in the design, implementation, supervision and maintenance of works, as well as in the dissemination of good practice (point 3.v of the minutes of the private sector consultative meeting). The budget will support the design and construction of a range of coastal protection measures at three vulnerable coastal sites, so that there will be direct beneficiaries, with full climate resilience, by the end of the programme. The programme budget will also support development of the enabling environment i.e.: i) early warning system for incoming storm surge that will provide an immediate social benefit in reducing risk caused by storm events; ii) policy, fiscal and regulatory development, and iii) stakeholder training to promote compliance with climate-proofed planning, design, and location guidelines. Furthermore, the budget will support the dissemination and management of lessons learned from the programme, so that all Mauritians have a better understanding of climate change issues in the coastal zone and guidance on what practical solutions will suit each specific site. This three-pillar approach (implementation of coastal protection measures; development of the enabling environment and public awareness) is essential to the full replication of coastal adaptation measures at all coastal sites in ROM in the future. Not addressing any one of the pillars would reduce the effectiveness of the whole programme investment. The programme structure, with approximately 82% on technical solutions and 18% on enabling environment is believed to be the most effective and balanced way of realigning and initiating the coastal adaptation process in ROM, with a priority given to actual interventions that reduce coastal vulnerability.

41. For development of the enabling environment (early warning, policy mainstreaming, training), and information dissemination and management, there are no reasonable alternatives to the approaches suggested in the programme, as the programme is designed to address *all* Government instruments that will have some relationship to coastal adaptation and will target the full range of coastal stakeholders and potential vulnerabilities. There are therefore no gaps in the reach of the programme, which will ensure that all the necessary approaches and tools are in place for full replication of adaptation measures to all vulnerable coastal sites in ROM. The combined expenditures for these components are about 18% of the total programme budget.

-

²⁹ See minutes of private sector consultation meeting, which confirms that this is in line with views from the private sector, point 3.iii. Demonstration is important to promote replication.

Most of the programme budget (82%) will go to implementation of the coastal protection sures. The cost effectiveness figures are summarised in Table 2 and discussed in more ill in paragraphs 43-50.))

Table 2. Cost effectiveness of the proposed coastal protection measures.

			astal protection measures.	
Project Site	Project Cost	Number of	Losses Averted/	Alternatives to
	(US\$)	Beneficiaries	Benefits Generated	Project Approach
				and Cost (US\$)
Mon Choisy	2,000,000	Up to 2,000	1,500-2,000 people	The only way the
			involved in the beach	beach can be
			tourism trade, including	sustained is to
			their dependents will	replicate the wave
			have job security and	attenuation function of
			maintenance of current	the reef (which is
			quality of life, as the	failing). Rehabilitation
			beach is maintained.	of coral reefs is
				extremely challenging,
			A project investment of	since traditional
			US\$ 2 million, will have a	methods, such as
			return of US\$ 128 million	coral transplants and
			(in 2010 dollars), which is	artificial reefs, are
			the accumulated beach	such small
			tourism revenue over the	interventions in a coral
			next 50 years which can	reef system that is
			be attributed directly to	under pervasive
			the viability of Mon	pressure. Any new
			Choisy beach.	coral patches or
				rehabilitated areas
			The failing reef systems	would still be under the
			will be replaced with	same pressures as the
			submerged berms, which	whole reef system,
			will help maintain the	including rising sea
			environmental integrity of	level (accelerating),
			the lagoons, beaches,	increased storm
			and backshore.	frequency, and
				bleaching events.
				Stop-gap measures,
				such as depositing
				sand on the beach
				(only to be lost during
				the first storm or
				strong spring tide) are
				a total waste of
				money, and at some
				point the dynamic
				beach zone is pushed
				into the backshore and
				coastal infrastructure,
				in any case. Other
				approaches are
				usually equally
				ineffective. A
				particular concern is
				that private
				landowners and hotels
				undertake their own
				remedial measures
				(usually trying to save
				a beach, for example,
	<u> </u>		<u> </u>	a bodon, for example,

Project Site	Project Cost (US\$)	Number of Beneficiaries	Losses Averted/ Benefits Generated	Alternatives to Project Approach and Cost (US\$)
				using groynes or seawalls) that are poorly informed, leading to adjacent beach loss, and eventually a total loss of the investment. The option of "doing nothing" has the cost of US\$ 128 million noted to the left.
Riviere des Galets	2,800,000	100-150	100-150 people will have no risk from surge flooding, as well as peace of mind, conducive to reinvestment in the community, and maintenance of current livelihoods. A project investment of US\$ 2.8 million is only 30% of the potential cost (US\$ 9.3 million) associated with moving the community to a safer location at a "green-field" site in a similar coastal area. A combination of offshore wave deflection, improved wave over-topping wall, redesigned seawall with appropriate slope and an effective drainage system for the village. The failing reef systems will be replaced with submerged berms, which will help maintain the environmental integrity of the lagoons, beaches, and backshore.	The alternative to the proposed approach is to do nothing, in which case the viability of Riviere des Galets will quickly diminish, with community structure and cohesion lost as people leave or die. The Government actually will not accept "neglect" as an option, since this community has already suffered the trauma of a severe storm surge. Another alternative is to relocate the community, which has a cost of US\$ 9.3 million, as noted to the left.
Quatre Soeurs	800,000	approx 1,000	Up to 1,000 people will have a refuge from frequent flooding, and will become familiar with clear options for protection of coastal infrastructure. A project investment of	The Quatre Soeurs project is intended to provide an adaptation response for coastal infrastructure and buildings in an area that is very vulnerable at the moment. "Doing nothing" means the

Project Site	Project Cost (US\$)	Number of Beneficiaries	Losses Averted/ Benefits Generated	Alternatives to Project Approach and Cost (US\$)
			US\$ 0.8 million will create a community sanctuary from frequent flooding and demonstrate infrastructure alternatives to minimize flooding risk in the future.	community will increasingly suffer the misery of frequent flooding, loss of goods, and damage to buildings, which will eventually force the migration of people to other locations, such as Port Louis, with possible social consequences (unemployment, community conflicts, increasing risk of crime, etc.). These "costs" are difficult to monetize, but like the case above, the Government is proactive on maintaining cohesive communities, and does not accept "neglect" as an option. Moving the community is an option, but even more expensive than the case for Riviere des Galets, given the
				larger population (therefore, more than US\$ 9.3 million).

Coastal protection measures: Proposed Actions and Alternatives:

Mon Choisy

43. For Mon Choisy, one of the five top beach destinations on the island of Mauritius, which is losing about 1-2 metres of beach width per year due to failure of reef function and increasing sea levels, replenishing the beach sand (a common strategy on the island of Mauritius) is a "band-aid" that is more cosmetic than anything else, and ultimately a waste of money. Building seawalls and revetments to protect the foreshore (the area behind the beach) is also ineffective, as these hard structures in the dynamic beach zone actually accelerate the loss of beach sediments from the littoral system (therefore, also a waste of money and in fact accelerating the problem). Mon Choisy is therefore at risk of disappearing over the next 10-15 years (it is a quite narrow beach), and the adjacent coastal road and buildings will then follow.

44. The only viable technical solution at this site is construction of offshore submerged detached wave attenuation structures³⁰ that simulate the reef function and allow retention of sand and eventual beach replenishment by natural means: this is the approach to be implemented in the technical project. With this approach, cost effectiveness can be determined. If it is assumed that Mon Choisy is 1/21 (about 5%) of the beach assets at risk (in fact, given its importance to visitors, it is probably more than this), then solving the beach erosion problem here, investing US\$ 2 million, will have a return of **US\$ 128 million** (in 2010 dollars),³¹ which is the accumulated beach tourism revenue over the next 50 years which can be attributed directly to the viability of Mon Choisy, otherwise lost if there is no suitable technical intervention. The proposed integrated approach for Mon Choisy therefore appears to be cost-effective, and will furthermore have additional value in replication at other similar sites. The demonstration activities proposed at Mon Choisy relates to beach and lagoon works and therefore do not require any permit from the relevant District Council. However, the concerned Organisations such as the Ministry of Housing and Lands, the Ministry of Environment & Sustainable Development, the Ministry of Fisheries and Rodrigues and the Beach Authority, which are the relevant ones, participated in the consultative process during the project formulation.

Riviere des Galets

45. In Riviere des Galets, approximately 100-150 people in 40 houses are at risk of flooding from storm surges. The Government has already invested several million dollars over the years in building seawalls and a wave overtopping wall at this extremely vulnerable site (open to swells from the whole of the southern Indian Ocean), but the fact is that these will not be effective and are already being undercut by very high wave energy which prevails at the site (therefore, a further waste of money). An alternative is to move the whole community, but this is both impractical (lack of alternative sites nearby) and expensive: the cost for "green-field" development for people in Riviere des Galets could be US\$ 9.3 million³².

46. Therefore, the proposed integrated approach in this programme is to invest US\$ 2.8 million (only 30% of the potential cost of moving the community) in a combination of offshore wave deflection, improved wave over-topping wall, redesigned seawall with appropriate slope, and a proper drainage system for the village. This appears to be the most cost-effective way to solve the coastal vulnerability problems at Riviere des Galets in a sustained manner (and the community will also benefit from the proposed early warning system). The demonstration activities proposed at Riviere des Galets relates to beach and lagoon works and therefore do not require any permit from the relevant District Council. However, the concerned Organisations such as the Ministry of Housing and Lands, the Ministry of Environment & Sustainable Development, the Ministry of Fisheries and Rodrigues and the Beach Authority, which are the relevant ones, participated in the consultative process during the project formulation.

Quatre Soeurs

³⁰ This will be subject to a scheduled technical assessment

See Section B above, and footnote 17; Mon Choisy, equivalent to 5% of the vulnerable beach assets, represents 5% of the accumulated beach tourism revenues – US\$ 2.55 billion – that can be maintained, if beach erosion is arrested.

³² This assumes that 40 houses would need to be built, requiring 2.6 hectares of land at US\$ 3.25 million (current coastal property value of US\$ 0.5 million/acre³² (equivalent to 0.4 hectares), which accommodates the required building-to-land ratio of 20%, and an average house area of 130 square metres). With construction costs of US\$ 700/m², the total construction cost would be US\$ 3.64 million; then an additional 40% for road, infrastructure, and service connections (assuming "green-field" development); and, 10% for transaction and transportation costs, the total cost of relocating the Riviere des Galets community would be US\$ 9.3 million.

- 47. Quatre Soeurs is a slightly different case from Mon Choisy and Riviere des Galets. This community suffers frequently from flooding due to high tides and storm surges, which is an inconvenience and a serious disruption of the community. Nevertheless, the community would benefit from re-construction of the community centre (which currently floods), with the building elevated on stilts and further protected with replantation of mangroves (Quatre Soeurs is a mangrove area, but there are few mangrove trees in the adjacent lagoon, so the full potential of wave attenuation induced by mangrove tree clusters is not being realized). The new building will provide a refuge for the whole community during storms and spring tides, and will also demonstrate an infrastructure alternative for coastal areas that is not restricted by the new setback rule (30 metres). The setback is intended to protect buildings and coastal habitats, but is also likely to preclude any development in many coastal areas, as many sites are already saturated - there is no room for new buildings that can meet the 30-metre setback. There is already a 5% deviance rate (new buildings that do not meet the setback rule), so reasonable alternatives that allow safe encroachment over rocky shores and muddy lagoons (not beaches) warrant some attention. The District Council of Grand Port-Savanne (for Quatre Soeurs) has conveyed it has no objection to the proposed project (as per note in annex).
- 48. The only alternatives for Quatre Soeurs include "doing nothing", which will eventually lead to attrition of the community as people move away, as the frequency of flooding increases in the future, or moving the community, which is a very expensive option (given the larger population, more expensive than the US\$ 9.3 million that would be required to move the Riviere des Galets community). Given these alternatives, which are either neglectful or expensive, the proposed investment for Quatre Soeurs (US\$ 0.8 million) is being set up as a demonstration of building options in the coastal zone; fully monetized cost-benefit analysis is difficult for this site, but if the approaches demonstrated at Quatre Soeurs are replicated in and adjacent to the community, the investment should be cost-effective in keeping the community secure and cohesive, and the community will have a refuge during flood events.
- 49. To further illustrate the catalytic effect of the proposed programme, calculations were made to determine the total costs of adaptation in the coastal zone on the island of Mauritius (an investment that the Government of Mauritius and the private sector should make over the next 10-20 years, to achieve climate resilience in the coastal zone that is effective to at least 2060³³), to ascertain the leveraging value of this programme and the return for the full required investment in coastal adaptation.
- 50. The total cost of adaptation (in 2010 dollars) to address incremental effects of climate change in the coastal zone on the island of Mauritius expected over the next 50 years (due only to sea level rise and increasing frequency and intensity of storms) is estimated to be US\$ 775 million, or about 23% of the cost of doing nothing (the baseline), which is US\$ 3.362 billion (see paras 35-38 for details). This investment would need to be made over the next 10-20 years to properly arrest degradation in the coastal zone (see footnote 26). The proposed programme budget is US\$ 8.4 million, or about 1% of the total cost of coastal adaptation on the island of Mauritius; therefore considered to be a catalytic investment, which will ensure that all future replication of coastal adaptation measures on the island of Mauritius will bring the full return estimated above (and if replicated on the other islands, additional benefits would accrue). The estimates have been derived as follows:

³³ Note that all valuations of future costs and benefits are based on the next 50 years – to 2060, but it is expected that the required investments will be (should be) made in the next 10-20 years, which is a reasonable timeframe and pacing for the Government of Mauritius and the private sector to fully replicate climate resilient approaches throughout Mauritius.

Beach Erosion

- 51. At some point in the next 50 years all beaches on the island of Mauritius may undergo accelerated erosion due to rising sea levels, increasing storm frequency and intensity, and failing reef function³⁴, then approximately 20 kilometres of alternative wave attenuation structures will be required to deal with this problem (addressing about 27 km of beach length; assuming that the total length of a wave attenuation device would be about 75% that of the eroding beach that it is expected to protect, which is a coastal engineering norm). Using the Ministry estimate of US\$ 3.4 million per 100 metres of wavebreaker (located in the nearshore)³⁵, the total cost of constructing this alternative to a failing reef system would be about US\$ 680 million (in 2010 dollars). In addition to these structures, there would have to be investments in suitable beach crest vegetation, which might require an additional US\$ 20 million.
- 52. The total cost of adaptation measures to protect the beaches on the island of Mauritius would therefore be about US\$ 700 million over 10-20 years (although ongoing annual maintenance of beaches would then perhaps be less expensive than at present, so there is a net savings in that regard), but bringing a return of US\$ 2.55 billion over 50 years (see Part II, Section B, paragraphs 34-36 – this is lost beach tourism revenue if the baseline (doing nothing, or doing the wrong thing) were to persist; the return might be even higher, as the full cost of adaptation assumes that all beaches in Mauritius may be at risk at some point in the next 50 years, so all beach tourism revenue could be at risk, not just the 11% calculated conservatively in Part II, Section B, paragraph 36.

Coastal Infrastructure (such as roads and buildings)

- 53. Preventative works (roadbed reinforcement, sloped revetments, raising roadbeds in floodprone areas, cross-drainage, retrofitting public buildings on stilts, as well as addressing protection measures for coastal communities which are vulnerable to surges, such as Riviere des Galets) undertaken over the next 10-20 years could cost US\$ 75 million (based on rough estimates of lengths of vulnerable roads and number of public buildings at risk, and the unit costs for road work and building construction noted in this document and the draft Second National Communication). On the other hand, the ongoing cost of repair of infrastructure damage due to storms and erosion over 50 years was estimated in Part I, Section B, paragraph 36 at **US\$ 0.5 billion**.
- 54. The total cost of relocating people from surge-prone areas to safe areas, but still in reasonable proximity to the coast where they will continue to undertake their livelihoods (an ultimate solution that does not require any interventions at the affected sites) can be estimated, serving as a "proxy", or a replacement, for the value of a safe coastal location. Using Mauritiusspecific land, construction, and transaction costs (a current coastal property value of US\$ 0.5 million/acre³⁶ (equivalent to 0.4 hectares); a building-to-land ratio of 20%; an average of 4.7 people per house; 50% additional number of buildings evident in businesses and public buildings; an average house area of 130 square metres³⁷; construction costs of US\$ 700/m²; 40% additional for road, infrastructure, and service connections (assuming "green-field" development); and, 10% for transaction and transportation costs - all these figures being conservative, for a robust estimate), then the total cost of re-establishing all people who are vulnerable, in 2010, to storm surges is US\$ 312 million (assuming practical alternative coastal

³⁴ At the moment, 23% of the beaches on the island of Mauritius are eroding; it can be expected that *all* beaches will face an increasing erosion risk as sea level rises, possibly in an accelerating manner, and storm frequency increases - this is the conservative assumption used here.

35 Unpublished data in the draft Second National Communication.

³⁶ Based on review of current coastal properties for sale on the island of Mauritius.

³⁷ CSO, Construction Price Index, 2008.

sites could be found and developed)³⁸. With the benefit of precluded repair costs for damaged infrastructure (paragraph 53) and the benefit of avoiding the relocation of vulnerable coastal communities (immediately above), the adaptation investment for climate-resilient coastal infrastructure (US\$ 75 million) could have an accumulated return of about US\$ 0.8 billion over the next 50 years.

- **4.** Describe how the project / programme is consistent with national or sub-national sustainable development strategies, including, where appropriate, national or sub-national development plans, poverty reduction strategies, national communications, or national adaptation programmes of action, or other relevant instruments, where they exist.
- 55. ROM completed its First National Communication in 1999 and is currently completing the draft Second National Communication. The proposed programme is completely consistent with the priority given by the Government and stakeholders, in both documents, to adaptation measures in the coastal zone, recognizing the dependence of the Mauritian economy on beaches, the reefs, and the resources in the lagoons. Sea level rise, and the increasing risk of storm surges, are given due attention in all climate change documents in ROM.
- 56. The proposed programme addresses the gaps in policies, capacity, and lack of understanding of practical technical options that are frequently referred to in a series of documents, including:
 - the National Environmental Action Plan (NEAP 1, 1988 and NEAP 2, 1999), which underscores the importance of proper planning and development in the coastal zone;
 - the National Development Strategy (2003) which establishes the commitment toward sustainable coastal land use and development, including mitigating the impacts of climate change and addressing coastal erosion; and,
 - the Environmental Protection Act (2002), which emphasizes the need for environmental impact assessment (including strategic environmental assessment for new policies or development plans), but also implicitly recognizes the lack of technical capacity for both undertaking and reviewing EIAs.
- 57. The programme also recognizes the challenges inherent in the National Tourism Development Plan, which, as mentioned previously, aims to double the number of tourist arrivals by 2015. With a primary focus on beach tourism, and recognizing the commitment to sustainable coastal land use (the National Development Strategy) and the increasing risks identified in the National Communications, the proposed programme will work at the crux of the matter: how to accommodate an increase in beach tourism in the face of increasing rates of coastal degradation caused by climate change, the two dynamics working in opposition. Saving the beaches and ensuring that future infrastructure development in coastal areas is climate resilient, the main outcomes of the proposed programme, will achieve the balance between

³⁸ This assumes that, if communities were to be moved, that would happen over the next 10-20 years, with costs expressed in 2010 terms.

future development, management of climate variability, and maintaining the integrity of the coastal zone in ROM.

- 58. The National Environmental Action Plans, and the Integrated Coastal Zone Management Unit in the Ministry of Environment and Sustainable Development, which has been established to respond to environmental issues in coastal areas, also emphasize the need to maintain water quality in the lagoons (which currently suffer from agricultural run-off, leachate from septic tanks, and untreated sewage, in some cases). Poor water quality in the lagoons is one of several factors which reduce the viability of the reefs, which are critical for development and maintenance of the beaches. The programme will focus specifically on replacing the reef function in areas where beaches are eroding, not on wastewater management *per se*, as this issue is not directly tied to climate change³⁹. The integrity of the wave attenuation structures will not be dependent at all on water quality; they will be constructed under the assumption that coral reef function will continue to degrade (or at least will not improve in the foreseeable future). Regardless of this, wastewater management in ROM is absolutely critical, and should be addressed through existing regulatory measures and improvement in the effectiveness of the Environmental Police. There is a risk that, even if all beaches can be saved through appropriate adaptation measures, poor water quality in the lagoons will keep the beach tourists away.
- 59. The proposed programme is completely convergent with the UNDP Country Programme (2009-2011). The Country Programme is anchored in the ROM Ten-Year National Economic Reform Programme, with a focus on capacity development in four strategic national initiatives, including the Empowerment Programme (EP), the "Zone d' Education Prioritaire (ZEP), Programme-Based Budgeting (PBB) and sector strategies, and environmental protection, energy, and management of natural resources. The proposed adaptation programme is obviously aligned with the latter strategic initiative. In addition, the proposed programmes in line with UNDP's Strategic Plan (2008-2011), as it promotes inclusive growth, gender equality, and MDG achievement, as well as addressing environment and sustainable development. In implementing the Country Programme, UNDP seeks to develop national capacities through policy advice, advocacy, and technical support for implementation, which is consistent with the intent and structure of the various programme components.
- **5.** Describe how the project / programme meets relevant national technical standards, where applicable.
- 60. For the coastal protection measures at the three proposed sites, various national technical standards apply, with which the project will be compliant. These include the following:
 - an EIA license, which will involve specification of the technical projects, baseline studies, public consultation, an Environmental Management Plan and completion of the EIA process, for ultimate approval by the Ministry of Environment and Sustainable

Second Sewage Master Plan is currently under preparation, with tenders having already been launched for the recruitment of consultancy firms.

33

³⁹ The focus of the present proposal has been purposely laid on coastal zone management without integrating the wastewater management component, so as not to overlap with ongoing programmes. The Republic of Mauritius aims at 50 % connection of the Mauritian population to sewer networks by 2015, with a target of 80 % connection by 2030. RoM has thus been implementing its First Sewage Master Plan, with several projects having either been already implemented or heading towards completion; e.g. ,the Grand Baie Sewage Plan, St. Martin Sewage Plan, Montagne Jacquot Treatment Plan, and the Plaine Wilhems Sewage Project. A

Development (this has already been accommodated in the project timeframe and required technical work);

- a Beach Authority Clearance, as all hard structures to be constructed under the project will be located along the crest of the dynamic beach zone, or offshore; they therefore fall under the jurisdiction of the Beach Authority (responsible for the beach and all areas out to 100 metres); the Beach Authority has been fully involved in consultations and proposal development, and welcomes any technical approaches that will protect the beaches;
- Government Clearance for Mon Choisy, Riviere des Galets and Quatre Soeurs for structures to be built has been obtained;
- A letter of no-objection from the Ministry of Housing and Lands (which is already informed of the proposed sites for the coastal protection measures, and has indicated informal approval);
- clearance from Ministry of Fisheries and Rodrigues (similarly, the Ministry of Fisheries and Rodrigues has reviewed the details of the proposed coastal protection measures and does not have objections);
- a Building Permit; required for the retrofitting of any buildings at Quatre Soeurs;
- a letter of no-objection from the Ministry of Public Infrastructure, Land Transport and Shipping and National Development Unit (this ministry has also been fully involved in consultations and proposal development and is supportive of the technical concepts).
- 61. In addition to formal approvals and required compliance with technical standards noted above, the proposed reconstruction of the community centre in Quatre Soeurs will require a variance from the set-back rule (in fact, the whole point of the innovation). All other hard structures at the three technical project sites will be considered as protective works and will undergo a coastal engineering screening to minimize risk of erosion or other secondary effects in adjacent areas. This screening will be undertaken by the proponents and the ICZM Division in the Ministry of Environment and Sustainable Development, and competent coastal engineers (provided for in the programme budget). Mauritian engineering standards will apply to the design, construction, and monitoring of the proposed structures at Mon Choisy, Riviere des Galets, and Quatre Soeurs, and there will be full consultation with stakeholders and beneficiaries at each site, so that the communities understand the concepts and can give their full endorsement to them.
- **6.** Describe if there is duplication of project / programme with other funding sources, if any.
- 62. There are three projects underway which have some bearing on climate change management in coastal areas in ROM. The themes and timeframes of these projects are described below, to indicate how synergies might be developed (some of these projects providing a platform for activities indicated in the proposed programme) and how duplication can be avoided.
- 63. The first project, "Maurice, Ile Durable" (MID, Programme for a Sustainable Mauritius: 2009 2012) is funded by the Agence Française de Développement (AFD), UNDP, and the Government of Mauritius. The main theme of the project is to reduce ROM's dependence on

fossil fuels, with a focus therefore on the energy sector. MID will promote adaptation as a deliberate process to guide policy to ensure sustainable development, reduce vulnerability, and minimise risk to humans from climate change. Given the thematic focus (mitigation), the lack of specificity on coastal areas, and the mention of adaptation in an over-arching manner (and the fact that the project is just starting), there should be minimal overlap with the proposed programme, and in fact plenty of time to ensure that synergies can be found.

64. The second initiative that is relevant is the US\$ 3 million "Africa Adaptation Programme -AAP", a regional programme supported by UNDP and funded by Japan, in which ROM is a participant. The AAP has a challenging agenda, is only just getting underway, and is expected to be completed by the end of 2012 (as the proposed programme is just getting up and running). The AAP is designed to: introduce dynamic, long-term planning mechanisms to manage the inherent uncertainties of climate change; build leadership capacities and institutional frameworks to manage climate change risks and opportunities in an integrated manner at the local and national levels; implement climate-resilient policies and measures in priority sectors; examine financing options to meet national adaptation costs at the local, national, sub-regional and regional levels; and, knowledge sharing so that national development processes can be adjusted to fully incorporate climate change risks and opportunities. Clearly, there is thematic overlap, but it is important to note that the AAP does not focus on the coastal zone (with two small exceptions, discussed below) and is very much concentrated on training and capacity building, rather than design and implementation of specific adaptation measures. As noted previously, AAP will be completed just as the proposed programme is getting established. Two outputs from AAP, directly related to coastal adaptation, can be incorporated into the proposed programme, to accelerate programme activities. These include generation of a detailed coastal flooding risk map, which can be used in Activity 1.1 in the proposed programme, and development of several cost-benefit analyses, which can be used to inform the development of the cost-benefit analysis course in Activity 4.3 in the proposed programme. previously, the AAP will take a higher-level view of climate change adaptation (without a specific focus on the coastal zone) and will run for a fairly short period. This will create a general awareness of adaptation concepts within Government agencies, which can then be exploited, expanded, and given a sharper focus during the five years of the proposed programme. All areas of convergence between the AAP and the proposed programme are noted in the Results Framework in Part III. Section D.

65. The third initiative that is relevant is the "Project to Reinforce the Capacity of Members of the Indian Ocean Commission (IOC) to Adapt to Climate Change", a 3-year €3,645,000 regional project that started in 2009, involving Comoros, Madagascar, La Réunion, ROM, and the Maldives. The focus of the project is establishing regional cooperation between member states of the IOC to better facilitate adaptation to climate change. With a focus on regional capacity (including delivery of formal and informal courses), the project is concerned with developing regional climate change models (the Indian Ocean has not yet been addressed by IPCC), so that there is a better understanding of the regional impacts of climate change, better capacity to identify the vulnerabilities in the participating countries, and development of a regional strategy on adaptation to climate change. Note that the project, in maintaining a regional overview, does not give a specific sharp focus to the coastal zone, and concentrates more on the drivers of climate change than on the specific measures that might apply in the coastal zone in ROM. It can therefore be seen to set the stage for understanding climate change; the proposed programme can then benefit from this more detailed understanding in setting the most appropriate adaptive measures in the coastal zone.

Table 3: Summary of complementarities between existing adaptation initiatives and the proposed AF programme.

	"Maurice, lle Durable" (MID, Programme for a Sustainable Mauritius (2009 - 2012)	"Africa Adaptation Programme" (2010-2012)	"Project to Reinforce the Capacity of Members of the Indian Ocean Commission (IOC) to Adapt to Climate Change" (2009 – 2011)
Thematic focus	Reduce RoM's dependence on fossil fuels; sustainable development.	Adaptation policy.	Adaptation science and policy.
Adaptation approach	A deliberate policy process to ensure sustainable development, reduce vulnerability and minimise risk to people from CC'	 The AAP is designed to: introduce dynamic, long-term planning mechanisms to manage the inherent uncertainties of climate change; build leadership capacities and institutional frameworks to manage climate change risks and opportunities in an integrated manner at the local and national levels; implement climate-resilient policies and measures in priority sectors; examine financing options to meet national adaptation costs at the local, national, subregional and regional levels; and, knowledge sharing so that national development processes can be adjusted to fully incorporate climate change risks and opportunities. 	Establishing regional cooperation between member states of the IOC to better facilitate adaptation to climate change. With a focus on regional capacity (including delivery of formal and informal courses), the project is concerned with developing regional climate change models (the Indian Ocean has not yet been addressed by IPCC), so that there is a better understanding of the regional impacts of climate change, better capacity to identify the vulnerabilities in the participating countries, and development of a regional strategy on adaptation to climate change.
Gaps	Does not focus on adaptation in coastal areas, or on	Does not focus on adaptation in coastal areas or on implementation of	Does not focus on adaptation in coastal areas or on
Suparaisa	implementation of concrete adaptation measures.	concrete adaptation measures.	implementation of concrete adaptation measures.
Synergies		The AAP will take a higher-	The project can be seen

4.3 in the proposed programme.

- **7.** If applicable, describe the learning and knowledge management component to capture and disseminate lessons learned.
- 66. Learning and knowledge management is recognized as an important component of the programme, reflecting one of the key themes of the Adaptation Fund. Seven percent of the programme budget is directed to this outcome, and all other programme components related to policy mainstreaming, the monitoring system, and the coastal protection measures are designed to produce results that will go into the materials required for subsequent capacity-development and public awareness-raising. The outputs in the knowledge management component of the programme (#5) are as follows:
- Handbook, guidelines, training modules, and website content capturing best coastal adaptation practices for the Mauritius context, including ecosystem-based approaches.
- Comparative assessment of the cost effectiveness of infrastructure and ecosystem-based adaptation approaches.

- Comparative assessment of coastal zone adaptation measures in the southern Indian Ocean, with potential application in ROM, through dissemination of lessons learned from the programme and examination of experiences in other countries.
- Interpretive signs and small-scale models of coastal processes designed and installed at
 each site, explaining the science of climate change and coastal processes (in lay terms), so
 that the linkages between weather, stability of coastal features, and adaptation measures
 are clear.
- Public awareness campaigns on climate change in the coastal zone designed and delivered, involving the Mauritian media (TV, radio, Internet).
- Priority ranking of vulnerable coastal sites established, to guide the order of future investment by the Government of Mauritius and the private sector.

67. In addition to the programme-specific knowledge management activities, the Government of Mauritius and UNDP will take advantage of various sponsored networks to disseminate programme results and to increase awareness of what the programme is addressing and how it is doing that. This will include the "Adaptation Learning Mechanism (ALM)" and "wikiADAPT", with a focus on documenting the following:

- assessment of the costs and benefits of adaptation;
- the value of ecosystem services and ecosystem-based options for adaptation;
- best practices in integrating adaptation into national and local development policy, and programme design and implementation mechanisms;
- lessons learned with regard to removing the most common barriers to adaptation, with special attention to the roles of local partners, Government, international partners, and UN agencies and International Financing Institutions (IFIs);
- the conditions for success, and failure factors, with regard to replication and scaling up;
- exploring the catalytic role of public policy (fiscal and regulatory) and possible leverage in financing.

68. Annual programme monitoring visits and quarterly and annual reporting will ensure that lessons can be captured as they are generated, both to refine programme design and direction, as required, and to feed into the broader mechanisms referred to above. All monitoring information and any reflections on the programme will be shared with stakeholders, so that a common understanding of appropriate project design, implementation measures, and necessary flexibility is developed, which will help enormously in designing the required replications of the coastal adaptation measures throughout ROM (and elsewhere, hopefully).

- **8.** Describe the consultative process, including the list of stakeholders consulted, undertaken during project preparation.
- 69. During the development of original concept (the first draft proposal submitted to the Adaptation Fund Board in April 2010), all major Government stakeholders were consulted and consensus was developed with regard to the main theme of the programme and its structure, as well the approximate budget weighting for the different components. The stakeholders consulted were as follows:
 - 1. Ministry of Finance & Economic Development
 - 2. Ministry of Tourism and Leisure
 - 3. Ministry of Local Government and Outer Islands
 - 4. Ministry of Fisheries and Rodrigues
 - **5.** Ministry of Housing and Lands
 - **6.** Ministry of Public Infrastructure, National Development Unit, Land Transport and Shipping & National Development Unit (Public Infrastructure Division)
 - 7. Meteorological Services
 - **8.** District Council North, Pamplemousses/Rivière du Rempart District Council (for site at Mon Choisy)
 - **9.** District Council Grand Port Savanne, District Council Head Office (for site at Riviere des Galets and Quatre Soeurs).
 - 10. Road Development Authority
 - 11. Beach Authority
 - 12. University of Mauritius.
 - 13. Mauritius Oceanography Institute
 - 14. Indian Ocean Commission
 - **15.** International Organization for Migration
 - **16.** Mauritian Wildlife Foundation
 - 17. Mauritius Marine Conservation Society
 - 18. CEDREFI.
 - 19. Central Statistical Office
- 70. For development of the full proposal, the stakeholder consultation process (in September 2010) was more formally designed, and coordinated by the Ministry of Environment and Sustainable Development, with three workshops/briefings, and opportunities provided for additional bilateral meetings and field visits. During these meetings and site visits, the merits of the proposed technical interventions were thoroughly discussed and consensus was reached on their inclusion in the proposal. Furthermore, all stakeholders, including the District Councils, have had an opportunity to review and comment on the project proposal. This process was managed by the Ministry of Environment and Sustainable Development (Climate Change Division) and involved:
- First Working Group Briefing: review of the programme structure, the comments from the Adaptation Fund technical review of the concept, and discussion of information gaps and site selection criteria for the proposed project sites.
- One-on-one meetings with all stakeholders, to facilitate additional data collection and verification of programme priorities.

- Brainstorming Workshop with Working Group: inventory of all vulnerable coastal sites, development of the site selection criteria, and development of arguments for cost-benefit analysis and project site justification.
- Second Working Group Briefing: review and consensus on the revised programme structure and the economic arguments for the various programme components.
- Field visits to Riviere des Galets and Mon Choisy, to consult with beneficiaries and to scope the range of technical options for these sites (Quatre Soeurs was examined through satellite images). Satellite images were also used to verify technical options for Mon Choisy and Riviere des Galets.
- Meetings with the Deputy-Director, Director, Supervising Officer, and Minister of Environment and Sustainable Development, for concurrence with the revised programme.
- 71. The stakeholders who were involved in this process through the month of September were as follows:
- Ministry of Environment and Sustainable Development.
- Ministry of Finance & Economic Development.
- Ministry of Tourism and Leisure.
- Ministry of Local Government and Outer Islands.
- Ministry of Fisheries and Rodrigues.
- Ministry of Housing and Lands.
- Ministry of Public Infrastructure, National Development Unit, Land Transport and Shipping & National Development Unit (Public Infrastructure Division).
- Mauritius Meteorological Services.
- District Council North, Pamplemousses/Rivière du Rempart District Council (for site at Mon Choisy).
- District Council Grand Port Savanne, District Council Head Office (for site at Riviere des Galets and Quatre Soeurs).
- Road Development Authority.
- Beach Authority.
- University of Mauritius.
- Mauritius Oceanography Institute.
- Indian Ocean Commission.
- International Organization for Migration.
- Central Statistics Office.
- Representatives in communities in Mon Choisy and Riviere des Galets.
- 72. All Government stakeholders involved in the consultation process were given various drafts of the programme proposal, so that comments on specific elements of the programme could be collected and addressed in the final draft.
- 73. A consultative meeting was held with representatives of the private sector on 28 June 2011. The minutes and participants list is attached at Annex 2. A presentation was given by the Ministry of Environment and Sustainable Development on the proposed programme. Interventions made by the private sector as well as emails and letters of support show that the private sector fully supports the programme. The main points put forward by the private sector are as follows:

- demonstration projects are important to showcase innovative approaches to CCA, which could eventually be replicated;
- there was an appreciation that CCA measures need to mitigate long-term risks, not just focus on short-term;
- private sector agreed that they will contribute to the design and implementation (including direct financing) of works, supervision and maintenance of works, and to the sharing of information, know-how and good practice;
- Government policy needs to incentivize adaptation investment, eg through fiscal incentives.
- **9.** Provide justification for funding requested, focusing on the full cost of adaptation reasoning.
- 74. **Outcome 1:** Increased adaptive capacity within relevant development and natural resource sectors
- 75. Baseline: The beach at Mon Choisy (one of the top five beaches on the island of Mauritius) is eroding at a rate of about 2 metres/year, and risks disappearing within the next 15-20 years. The community at Riviere des Galets is exposed to storm surges, with a failing seawall, openings in the wave overtopping wall, and an inadequate drainage system in the village - this community has experienced storm surges in the past and is living in fear of the next surge. Buildings in Quatre Soeurs frequently flood during high tides, and the community does not have a refuge from future floods. Current measures at all three sites (importation of sand at Mon Choisy, and cutting the casuarina trees along the beach crest; a failing seawall at Riviere des Galets; and no interventions at Quatre Soeurs) will not address any future risks related to climate change. The loss of the beach at Mon Choisy could result in a loss of US\$ 128 million in beach tourism revenue over the next 50 years. If no further measures are implemented at Riviere des Galets, the community is likely to suffer attrition over the next ten years; the cost of moving the community to another coastal location could be as high as US\$ 9.3 million. At Quatre Soeurs, an increased incidence of flooding will stress the community and lead to some attrition as well; the cost of moving the community to another suitable location is even higher than the cost of relocating the community at Riviere des Galets, so this is not a viable option.
- 76. There is no coastal monitoring system in place that helps explain the linkages between weather events and coastal processes on the island of Mauritius. As a consequence, coastal zone practitioners and scientists in ROM are unable to inform the policy and decision-makers with regard to the most appropriate coastal adaptation measures that should be incorporated into future coastal zone development plans, and there will continue to be beach erosion, building and infrastructure failures due to accelerating sea level rise and increasing frequency of storm surges, with significant costs due to required maintenance and repairs and lost revenue from beach tourism.
- 77. Adaptation Alternative: The proposed alternatives for the three sites involve design and construction of site-specific technical interventions that will resolve the climate change issues at these sites in a sustained manner. An equitable spread of women and men will be consulted over the social and economic feasibility of different adaptation options. The overall process includes determining the chronology of coastal process "events" at each site in the past and improving the understanding of physical processes at each site, through collection of

oceanographic data in quiet and active periods. Detailed technical specifications and costs for physical interventions at each of the three sites will then be determined. Interventions at Mon Choisy will include construction of detached offshore submerged wave attenuation structures (sloped rock mounds) to induce sediment retention and accumulation, as well as planting of mangroves in the lagoons, and planting vegetation on the beach crest. At Riviere des Galets, interventions will include repair and re-sloping of the seawall, construction of detached offshore submerged wave attenuation structures (sloped rock mounds) to deflect erosive waves away from a failing gabion revetment, sealing the wave-overtopping wall, development of a drainage scheme for the backshore, to re-direct surge flood water and wave-overtopping water from the village (where it is currently trapped) to the back of the bay, and planting of beach crest vegetation. At Quatre Soeurs, the proposal includes re-constructing public buildings at risk (the community centre, to start with) on stilts, fitted with rainwater harvesting tanks and solar panels, and planting of mangroves (to reduce wave energy at the shore).

- 78. Furthermore, the programme will design and implement a coastal process/weather event monitoring system, in line with the Environment Management Plan, that will fill the gap in understanding of climate change processes in the coastal zone. This will involve definition of the appropriate parameters for a coastal monitoring system and its subsequent design, implementation of the coastal monitoring system at eight locations around the island of Mauritius; and, regular reporting of data, analysis, and interpretation made available to all coastal practitioners. The monitoring results will be used to inform technical design of coastal structures, and the coastal monitoring approach can then be used to measure the effectiveness of the programme's coastal protection measures.
- 79. The total cost of these activities at the three coastal sites, including the monitoring between coastal processes and weather, is US\$ 6,465,700. The estimated number of direct beneficiaries is about 3,150 people.
- 80. Outcome 2: Reduced exposure at national level to climate-related hazards and threats
- 81. Baseline: Mauritius Meteorological Services provides warnings to shipping based on perceived wave climate, and cyclone warnings for the general populace, but this system does not anticipate rogue swell conditions, which are not always due to local cyclones, but sometimes are caused by convergent weather systems quite far from ROM. As a consequence, vulnerable coastal communities cannot prepare for potential surges and flooding, and suffer stress and insecurity during periods of heavy seas, and actual loss of goods and building damage when surges do strike. For example, a surge struck Riviere des Galets in May 2007 which resulted in flooding and damage to approximately 40 buildings, with a perceived high risk of loss of life as well. With over 3,400 people living in coastal areas subject to storm surge, there is a significant risk of loss of life, damage to property, and structural failures in the future, the total cost of which will depend on how frequent and how severe future storm surges are. The cost of moving vulnerable communities away from surge-prone areas is estimated to be US\$ 312 million.
- 82. Adaptation Alternative: The proposed alternative will involve assessment of the usefulness and practicality of the sea surface satellite data at the Mauritius Oceanography Institute and the Mauritius Meteorological Services weather forecasting and warning system, so that parameters and analytical procedures for the early waning system can be defined. The early warning system will then be re-designed, improved, tested, and implemented during the course of the programme, so that all coastal communities in ROM (Mauritius, Rodrigues, and Agalega) will

_

Subject to a scheduled technical assessment

have a much-reduced, hopefully negligible, risk associated with future storm surges. This early warning system will link to the existing early warning system for cyclones. The cost of activities under Outcome 2 is US\$ 133,705.

- 83. **Outcome 3:** Strengthened institutional capacity to reduce risks associated with climate-induced socioeconomic and environmental losses
- 84. Baseline: Public agencies are unclear on their obligations regarding management of climate change effects in the coastal zone, and the private sector and general populace do not know what options there are for coastal adaptation, nor how to initiate such measures in the most practical, cost-effective manner. In addition, Mauritian engineers are not familiar with the designs and construction techniques required to develop effective coastal protection measures that will address future sea level rise and increasing frequency of storm surges, and decisionmakers are not experienced in the application of cost-benefit analysis, which is required to make appropriate decisions on interventions required to protect coastal assets in the future. The real concern with this baseline is that individuals, businesses (especially hotel operators), and Government agencies will continue to undertake ad hoc measures to protect their individual coastal territories or public areas, not being properly informed, and perhaps even accelerating coastal erosion rates, or increasing the climate change risks in adjacent properties, inducing ever-increasing costs related to repair of coastal infrastructure and leading to further losses of beach tourism revenues. Millions of dollars have been spent in the last five years on beach remediation and wave-breaker structures (Government and private) that have failed. If future interventions are not properly designed, the total cost of inefficient, ineffective, or non-existent coastal protection measures will be the accumulated value of beach erosion, damaged coastal infrastructure, and relocation of coastal communities, equivalent to US\$ 3.362 billion over the next 50 years. There is no evidence-based assessment of the cost effectiveness of eco-system based approaches for coastal zone protection compared to built solutions.
- 85. Adaptation Alternative: The proposed alternative is to focus on capturing the lessons learned from the other programme outcomes and capturing them in a handbook that can then be used, with tailoring for specific stakeholder groups, to disseminate best coastal adaptation practices to address all issues in the coastal zone of ROM. These should include a comparison of the cost effectiveness of eco-system based approaches with built infrastructure, to inform adaptation planning for RoM. Formal stakeholder and practitioner training is expected twice per year over three years. The programme will also support the design and delivery of a coastal engineering short course (at least twice during the programme period), to develop engineering expertise that can then be used for the proper design and construction of coastal protection measures throughout ROM. The programme will also support the development and delivery of cost-benefit analysis courses for practitioners and decision-makers to be delivered at least four times during the programme period. An equitable number of women and men will be included in the training programme. The cost of activities under Outcome 3 is US\$ 394,025.
- 86. **Outcome 4:** Improved policies and regulations that promote and enforce resilience measures
- 87. Baseline: Current policies and regulations in ROM are inconsistent with regard to management of climate change effects in the coastal zone (they do not envision the coastal zone in 2060), and do not provide clear guidance or incentives for practical implementation of adaptive measures. This partly reflects the confused jurisdictions of various ministries and agencies with regard to authority and regulations that apply to beaches, lagoons, and reefs, and also the variable understanding of how exactly climate change manifests itself in the coastal

zone and what are the appropriate technical options that need to be accommodated in policies and regulations. As a consequence, future development of infrastructure and buildings in the coastal zone will risk being vulnerable to increasing sea level and an increased frequency of storm surges, resulting in beach erosion, infrastructure damage, and flooding of buildings in low-lying coastal areas, with a potential cost to the Mauritian economy of US\$ 3.362 billion (in 2010 dollars) over the next 50 years.

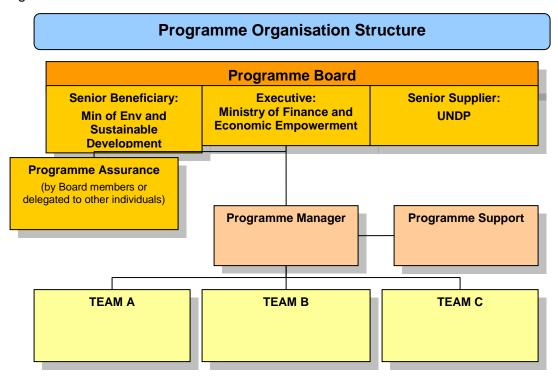
- 88. Adaptation Alternative: The proposed alternative is to develop a National Coastal Zone Adaptation Strategy which addresses all perceived climate change risks in the coastal zone over the next 20 years, with clear recommendations for appropriate policies, regulations, and quidelines for adaptation. This effort will be reflected in District Outline Schemes and the National Tourism Development Plan recognizing spatial limitations and capacity limits related to climate change risks. These plans will provide guidance on appropriate locations and designs for infrastructure. EIA guidelines with respect to coastal protection and rehabilitation works will be developed. The programme will facilitate development of a "toolbox" with the most appropriate technical, institutional, regulatory, and economic instruments available for all coastal Recommendations will be developed regarding the structure and practitioners in ROM. processes of an oversight and regulatory body that addresses all climate change issues in the coastal zone with jurisdictional clarity, and this body will be established as a "clearinghouse" for all climate change issues in the coastal zone by the end of the programme. Finally, there will be analysis and development of recommendations for design and implementation of economic instruments that will facilitate public and private sector compliance with the best coastal adaptation practices. The cost of activities under Outcome 4 is US\$ 350,050.
- 89. **Outcome 5:** Effective capturing and dissemination of lessons from the applied activities in the programme.
- 90. Baseline: There is no consistent awareness nor understanding of the implications of climate change in the coastal zone; households, communities, and Government organizations do not factor into their plans and activities the possible climate change effects. The consequence is that individuals do not understand the future consequences of their actions in the coastal zone, how their buildings and infrastructure may be impacted by rising sea level and more frequent storm surges; nor do they have adequate information for accommodating climate change effects in their development plans. At the moment, without clear policy direction and economic instruments which can induce appropriate development in the coastal zone, and without knowledge of a range of technical options that address site-specific coastal processes, coastal assets will continue to erode and buildings and infrastructure will suffer increasing risks from sea level rise and increased frequency of storm surges, with significant costs (for the Government and the private sector) accumulating and being re-directed away from other essential social services and better development opportunities. The cost to the Mauritian economy, associated with poorly informed coastal development, is part of the US\$ 3.362 billion noted above (the development of adaptation capacity, associated tools, and dissemination of pertinent information are closely linked).
- 91. Adaptation Alternative: The proposed alternative is a consolidated effort to disseminate the best coastal adaptation practices developed in the programme to all coastal stakeholders, practitioners, decision-makers, and scientists, women as well as men. This disseminated awareness and understanding of climate change and coastal processes, and the need for adaptation measures will reinforce the compliance with the developing policies, regulations, and technical approaches. The proposed activities will ensure consistent and comprehensive coastal adaptation themes in all training material produced by the programme, and delivery of

training and public awareness campaigns that is tailored to specific stakeholder groups. It is expected that Mauritian coastal practitioners will disseminate lessons from the programme to other countries in the southern Indian Ocean and to examine the experiences in those countries and their potential application to coastal sites in ROM. The programme will facilitate the development of interpretive models and signs, and dynamic explanations of coastal processes and climate change impacts at each of the three technical project sites. It is expected that the sites where the coastal protection measures are implemented will become visitor destinations in their own right, attracting scientists, the general public, and tourists. These efforts are expected to increase public awareness of the coastal adaptation issues in ROM and an understanding of possible solutions. Finally, through the outputs of the other programme components, the programme will support the assessment of all vulnerable coastal sites in ROM, with mapping, scaling, and assessment of the importance and degree of risk each site faces with regard to climate change in the future. This ranking of coastal site adaptation priorities will facilitate the order of replication of coastal adaptation measures, to be implemented by the Government of Mauritius and the private sector. In particular the relative merits and cost effectiveness of ecosystem-based approaches compared to built solutions will be analysed. The cost of activities under Outcome 5 is US\$ 561,350.

PART III: IMPLEMENTATION ARRANGEMENTS

- **A.** Describe the arrangements for project / programme implementation.
- 92. The programme will be implemented in the fashion in which it has been developed, with the Ministry of Environment and Sustainable Development taking the lead role in facilitating the logistics and delivery of all programme components, and each of the participating Government agencies taking a technical lead for specific activities, as identified in Section D below. The private sector will be represented on the Programme Board. UNDP will be responsible for management oversight, monitoring and evaluation (see Section C), and procurement of all equipment and technical services (using standard UNDP procedures), as a Multilateral Implementing Entity.
- 93. The key programme partners (to be involved in the various technical teams) include the following:
 - Ministry of Environment and Sustainable Development;
 - Ministry of Finance and Economic Development;
 - Ministry of Housing and Lands;
 - Ministry of Fisheries and Rodrigues;
 - Ministry of Public Infrastructure;
 - Beach Authority;
 - Ministry of Tourism and Leisure;
 - Ministry of Local Government and Outer Islands:
 - District Councils;
 - Mauritius Oceanography Institute;
 - · Mauritius Meteorological Services;
 - University of Mauritius; and,
 - Relevant NGOs.

94. The organization of the various programme partners, the executing entity (Ministry of Environment and Sustainable Development), and the implementing entity (UNDP) is shown in the figure below.



- 95. The Programme Board will be responsible for making management decisions for the programme, in particular when guidance is required by the Programme Manager. All decisions will be taken at the level of the project board chaired by MoESD comprising the relevant stakeholders and UNDP CO representative. The Programme Board will play a critical role in programme monitoring and evaluations by quality assuring the processes and products of the programme, and by using evaluations for performance improvement, accountability, and learning. It will ensure that required resources are committed and arbitrate on any conflicts that may arise within the programme, and will negotiate solutions as required. In addition, the Programme Board will approve the appointment and responsibilities of the Programme Manager and any delegation of its Programme Assurance responsibilities. Based on the approved Annual WorkPlan, the Programme Board will also consider and approve the quarterly plans and will also approve any essential deviations from the original plans.
- 96. In order to ensure UNDP's ultimate accountability for the programme results, Programme Board decisions will be made in accordance with the standards that shall ensure management for development results, best value money, fairness, integrity, transparency and effective international competition. Potential members of the Programme Board will be reviewed and recommended for approval during the Programme Appraisal Committee meeting. Representatives on the Programme Board are noted in the figure above. Within the Programme Board, the Senior Supplier's primary function will be to provide guidance regarding the technical feasibility of the programme. The role of the representative of the Senior Beneficiary will be to ensure the realization of programme results from the perspective of programme beneficiaries.

- 97. The Programme Manager will have the authority to run the programme on a day-to-day basis on behalf of the Implementing Partner (Ministry of Environment and Sustainable Development), reporting to the Director of Environment, within the constraints laid down by the Board. The Programme Manager's prime responsibility will be to ensure that the programme produces the results specified in the programme document, to the required standard of quality and within the specified constraints of time and cost. The Programme Support role includes programme administration, management, and technical support to the Programme Manager, as and when required.
- 98. All Government agencies and private sector representatives who are programme partners will be expected to contribute staff time and facilities "in kind" to the programme, for the Programme Board involvement, for the various workshops required to advance activities and facilitate collaboration, and for the technical involvement and oversight that may be required in the specific programme activities (within the technical teams). Operational costs associated with programme activities, that is, increments that are imposed by specific programme requirements, will be covered by the programme budget. On the issue of maintenance, the Beach Authority, working with the Ministry of Environment and Sustainable Development and the Ministry of Fisheries and Rodrigues, will maintain routine monitoring of the integrity and width of the beaches and shorelines being directly addressed by the proposed interventions, to determine the effectiveness of the protection works, and the quality of the surrounding environment. This will be initiated through the proposed coastal monitoring element of this project. If there are any weaknesses or failures in the structures that will be constructed during the project, evident from the inspection and monitoring programme, the Ministry of Public Infrastructure National Development Unit, Land Transport and Shipping will undertake the necessary repairs or adjustments, in consultation with the other Ministries involved and the Beach Authority.
- 99. Risk management and programme monitoring and evaluation are important elements of programme management and implementation and are addressed in Sections B and C below.
- **B.** Describe the measures for financial and project / programme risk management.
- 100. Potential programme risks are identified below, along with proposed countermeasures. It is assumed that all programme risks are "owned" by both UNDP, as the Implementing Entity, and the Ministry of Environment and Sustainable Development, as the Executing Entity, although UNDP has the ultimate responsibility with regard to all financial risks, and the right of cessation of activities, or withdrawal of funding in the event of risks that cannot be otherwise managed.

#	Description	Туре	Implications: Impact (I) & Probability (P) (1=low; 5=high)	Countermeasures/ Management Response
1	High level endorsement of proposed policy and regulatory changes to support coastal adaptation may be lacking (enabling legislation may be delayed); there may also	Political	Other ministries and agencies, such as Ministry of Finance and Economic Development, and the Beach Authority, may perceive a loss of power/ authority in terms of development and coastal areas, leading to lack of support	The Programme Steering Committee and the various programme activities will provide many opportunities for discussing the most appropriate institutional structures and processes for adaptation in coastal areas, hopefully building up a

#	Description	Туре	Implications:	Countermeasures/ Management
		71.	Impact (I) &	Response
	be concerns about creating a new climate change oversight function within the MinEnvSD that cuts across the jurisdictions of other ministries/agencies.		Probability (P) (1=low; 5=high) for the MinEnvSD, and lack of involvement in programme activities. P = 2 I = 4	consensus that gives a role to all relevant ministries/agencies.
2	Districts (local government) may perceive themselves in a peripheral role, with their development put aside for the sake of climate change adaptation.	Political	Local governments may minimize their involvement in the programme, or obstruct the development of planning guidelines that will dictate what is and is not acceptable in the coastal zone. P = 2 I = 4	Ensure adequate representation from the District Councils in the Programme Board and in programme activities; ensure that the positive results of the coastal protection measures are disseminated and well understood by the District Councils.
3	Government of Mauritius commitment to climate change management could wane as development priorities become more prominent and compete, especially in the run-up to elections.	Political	It may become more difficult to get the full engagement of higher level Government staff and politicians, if adaptation appears to constrain development, or has an apparent high cost that is not understood to bring benefits. P = 2 I = 3	Constant reiteration of the risks of climate change and the positive net benefits of adaptation investments is required.
4	There may be a misunderstanding about the jurisdictional area of an agency that has climate change management oversight and right of enforcement.	Regulatory	Discussions about the area of operation of various ministries and agencies (MinEnvSD, Beach Authority, Ministry of Public Works, etc.) may become a distraction from other programme activities and stifle the analysis of required institutional structures and processes for proper coastal adaptation. P = 2 I = 2	It is precisely the analysis of overlapping jurisdictions and conflicting regulations that will sort out respective roles and improve the situation for all ministries/agencies, so that coastal adaptation can proceed accordingly.
5	MinEnvSD may have limited management capacity for programme activities to be undertaken, and for the eventual assumption of climate change management oversight and enforcement; conflicts between the CC Cell and the ICZM Division may become apparent.	Organ- izational	Respective roles in the programme and foreseen beyond the programme period may remain clouded, or under constant discussion, without advancing the situation. P = 3 I = 4	UNDP will maintain a strong link with the programme, and the various programme activities that address institutional aspects will be guided by technical consultants, who will bring valid experiences from other countries, which should inform the situation in ROM.
6	Varying, possibly conflicting, perceptions of the climate change risks and coastal adaptation approaches may become apparent, based on previous experiences and technical expertise.	Operational	Confused expectations of the programme will disrupt the flow of programme activities and the collection of appropriate information; this in turn may limit the usefulness of programme outputs, or the degree to which various stakeholders use the information. P = 2 I = 4	Frequent dialogue with programme partners and reinforcement of solid principles of climate change management and appropriate adaptation measures will be required; several other projects (AAP and IOC) will help in this regard; the role of technical consultants will be important here.
7	Delays in fund transfers and procurement of technical services and equipment.	Financial	Late funding (slow transfer of funds) or limited absorptive capacity for the programme (UNDP/MinEnvSD) may delay some activities, and have a	Programme activities have been designed and paced to ensure a reasonable chance of completion over five years (a timeframe less than this would be too ambitious);

#	Description	Туре	Implications: Impact (I) & Probability (P) (1=low; 5=high)	Countermeasures/ Management Response
			knock-on effect, as outputs from one component are required for the initiation of other components. P = 2 I = 5	the Programme Board will provide required oversight for management of programme inputs.
8	Climate variability accelerates and coastal degradation occurs at a faster pace than anticipated.	Environ- mental	The proposed coastal sites for the coastal protection measures no longer fit the site selection criteria; the technical designs for the three sites do not correctly anticipate physical factors. P = 1 I = 5	The climate change models from the IOC project, and the nearshore oceanographic programme, should address this potential risk, or at least allow safety factors to be designed into the technical specifications for each site.

C. Describe the monitoring and evaluation arrangements and provide a budgeted M&E plan.

101. Programme monitoring and evaluation (M&E) will be in accordance with established UNDP procedures and will be carried out by the Programme Team and the UNDP Country Office. The Results Framework noted in Section D below defines the performance indicators for programme implementation at the output and outcome levels. The means of verification for each of these indicators will involve independent examination of the policies, guidelines, regulations, training materials, technical project interventions, and knowledge management outputs that the proejct will produce (all specified in the proposed targets, and therefore not repeated here or in the table in Section D). A Monitoring and Evaluation system for the programme will be established based on these indicators and the means of verification noted above, and will be the ultimate responsibility of UNDP. The table below describes the indicative M&E workplan and corresponding budget. Note that the M&E budget is absorbed within the Programme Cycle Management Fee noted in Part I.

Indicative Monitoring and Evaluation Workplan and Corresponding Budget.

Type of M&E Activity	Responsible Parties	Budget US\$ (excluding programme team staff time)	Time Frame
Inception Workshop and Report	Programme ManagerUNDP CO	Indicative cost: 10,000	Within first two months of programme start-up
Measurement of Means of Verification of programme results	 UNDP RTA/Programme Manager will oversee the hiring (specific studies and institutions), and delegate responsibilities to relevant team members. 	To be finalized in Inception Phase and Workshop	Start, mid- and end of programme (during evaluation cycle) and annually when required.
Measurement of Means of Verification for Programme Progress Reports on output and implementation	Oversight by ProgrammeManagerProgramme team	To be determined as part of the Annual Work Plan preparation	Annually prior to ARR/PIR and input to the annual work plans
ARR/PIR	Programme Manager and teamUNDP COUNDP RTA	None	Annually

Type of M&E Activity	Responsible Parties	Budget US\$ (excluding programme team staff time)	Time Frame
	 UNDP EEG 		
Periodic status/ progress reports	 Programme Manager and team 	None	Quarterly
Mid-term Evaluation	 Programme Manager and team UNDP CO UNDP RTA External Consultants (i.e., evaluation team) 	Indicative cost: 40,000	At the mid-point of programme implementation
Final Evaluation	 Programme Manager and team, UNDP CO UNDP RTA External Consultants (i.e. evaluation team) 	Indicative cost: 40,000	At least three months before the end of programme implementation
Programme Terminal Report	 Programme Manager and team UNDP CO local consultant 	None	At least three months before the end of the programme
Audit	UNDP COProgramme Manager and team	Indicative cost per year: 3,000	Yearly
Visits to field sites	UNDP COUNDP RTA (as appropriate)Government representatives	Minimal	Yearly
TOTAL Indicative Cost (excluding programme teatravel expenses)	m staff time and UNDP staff and	US\$ 187,000	

- 102. Once the programme starts, a Programme Inception Workshop will be held (within the first two months of the programme) involving those with assigned roles in the programme organization structure, the UNDP Country Office and, where appropriate/feasible, regional technical policy and programme advisors as well as other stakeholders. An Inception Workshop report is a key reference document and must be prepared and shared with participants to formalize various agreements and plans decided during the meeting. The Inception Workshop should address a number of key issues including:
- Assist all partners to fully understand and take ownership of the project. Detail the roles, support services and complementary responsibilities of UNDP CO and RCU staff vis à vis the project team. Discuss the roles, functions, and responsibilities within the project's decision-making structures, including reporting and communication lines, and conflict resolution mechanisms. The Terms of Reference for project staff will be discussed again as needed.
- Based on the project results framework finalize the first annual work plan. Review and agree on the indicators, targets and their means of verification, and recheck assumptions and risks.
- 3. Provide a detailed overview of reporting, monitoring and evaluation (M&E) requirements. The Monitoring and Evaluation work plan and budget should be agreed and scheduled.
- 4. Discuss financial reporting procedures and obligations, and arrangements for audit. Audits on the project will follow UNDP finance regulations and rules and applicable audit policies.

5. Plan and schedule Project Board meetings. Roles and responsibilities of all project organisation structures should be clarified and meetings planned. The first Project Board meeting should be held within the first 12 months following the inception workshop.

103. Programme progress will be monitored as follows:

- Programme progress on a quarterly basis will be monitored in the UNDP Enhanced Results Based Management Platform, and the initial risk analysis in the risk log will be updated accordingly.
- Annual Review/Project Implementation Reports (APR/PIR) will be prepared to monitor progress made from programme start-up and, in particular, for the previous reporting period.
- Periodic Monitoring through site visits: the UNDP CO and Regional Coordinating Unit (RTA) will conduct visits to coastal sites, based on the agreed schedule in the Programme Inception Report/Annual Work Plan to assess first hand the progress of the programme. Other members of the Programme Board may also join these visits. A Field Visit Report/BTOR will be prepared by the CO and the UNDP Regional Coordinating Unit and will be circulated after the visit to the Programme Team and Programme Board members.
- The programme will undergo an independent Mid-Term Evaluation. The Mid-Term Evaluation will determine progress being made toward the achievement of outcomes and will identify course correction, if needed. It will focus on the effectiveness, efficiency and timeliness of programme implementation; will highlight issues requiring decisions and actions; and, will present initial lessons learned about programme design, implementation, and management. Mid-term evaluation findings will be incorporated as recommendations for enhanced implementation during the final half of the programme's term. The organization, terms of reference and timing of the mid-term evaluation will be decided after consultation between the programme partners. The Terms of Reference for this Mid-term Evaluation will be prepared by the UNDP CO, based on guidance from the Regional Coordinating Unit. The management response and the evaluation will be uploaded to UNDP corporate systems, in particular the UNDP Evaluation Office Evaluation Resource Center (ERC).
- An independent Final Evaluation will take place three months prior to the final Programme Board meeting (prior to programme closure) and will be undertaken in accordance with UNDP guidance. The Final Evaluation will focus on the delivery of the programme's results as initially planned (and as corrected after the mid-term evaluation, if any such correction took place). The Final Evaluation will look at impact and sustainability of results, including the contribution to capacity development and the achievement of adaptation benefits. The Terms of Reference for this evaluation will be prepared by the UNDP CO, based on guidance from the Regional Coordinating Unit. The Final Evaluation should also provide recommendations for follow-up activities and will require a management response, which will be uploaded to PIMS and to the UNDP Evaluation Office Evaluation Resource Center (ERC).

- **D.** Include a results framework for the project proposal, including milestones, targets and indicators.
- 104. The results framework for the proposed programme is noted below, with required inputs (detailed budgets), expected outputs for each outcome, performance indicators, means of verification, and responsibilities. Activity budgets are also summarized by Programme Component in Part I.

Intended Outcome as stated in the Country Programme Results and Resource Framework:

Applicable Key Result Area (from 2008-11 Strategic Plan): Promote climate change adaptation.

Programme title and ATLAS IDS: Adapting Coastal Zone Management in Mauritius to Address the Impacts of Climate Change.

Outcomes	Outcome	Outputs	Output Targets	Means of \	/erification	Responsible	Inputs &
	Targets			Outcom	ne Level	Parties	Cost (US\$)
				Method	Timing		
Outcome 1		1.1 Detailed	1.1 Clear	Review of	Annual review.	1.Ministry of	1.1 International
(ATLAS Output)	No further erosion	technical	chronology of	coastal		Environment	consultant
Increased adaptive	at Mon Choisy	assessment of	coastal process	monitoring data		and Sustainable	74,250
capacity within	(beach accretion	each site, with	"events" at each	for the three	Semi-annual	Development;	National
relevant	of 2 metres over 3	chronology of	site over the last	technical	field trips.	Ministry of	consultant
development and	years); no surge	previous flood and	25 years and	project sites.		Finance and	63,000
natural resource	flooding and no	erosion events	oceanographic	Field		Economic	Travel
sectors, developed	further shore	and collection of	dataset (2 months	observations at		Development;	10,500
in a gender-	erosion at Riviere	nearshore	of data) for each	the technical		Ministry of	DSA
sensitive way.	des Galets; and,	oceanographic	of the three sites.	project sites.		Housing and	24,675
	no flooding of	data, during				Lands; Ministry	Local
<u>Indicators</u>	coastal public	"quiet" periods and				of Fisheries and	transportation
	buildings at	"active" periods				Rodrigues;	5,000
 No. of physical 	Quatre Soeurs.	(one month each)				Ministry of	Oceanographic
assets	Th - 444	to inform the				Public	gear leasing
strengthened or	The target for	design of the				Infrastructure;	20,000
constructed to	numbers of	technical				Beach Authority;	Printing
withstand	beneficiaries are	interventions at				Ministry of Local	3,000
conditions	as follows: Mon	each of the three				Government and	Miscellaneous
resulting from	Choisy: 1,500-	sites.				Outer Islands; District Councils:	5,000
climate variability	2000 people; Riviere des					Mauritius	Total
and change (by	Galets: 100-150					Meteorological	205,425
asset types)	-people; Quatre					Services:	(29,775 in
	Soeurs: 1000					Mauritius	2012; 175, 650
	people.					Oceanography	in 2013)
<u>Baseline</u>	реоріе.	1.2 Technical	1.2 Detailed			Institute:	111 2013)
(2010) = the beach		design of coastal	technical			University of	1.2
at Mon Choisy is		protection	specifications and			Mauritius.	International
eroding at a rate of		measures at each	costs for coastal			mauritius.	consultant
about 2		of three sites, with	protection				49,500
metres/year; Riviere		detailed costing,	measures at each				National
des Galets is		carried out in a	of the three sites,				consultant
exposed to storm		gender sensitive	carried out in a				31,500

Outcomes	Outcome	Outputs	Output Targets	Means of V	/erification	Responsible	Inputs &
	Targets			Outcom	e Level	Parties	Cost (US\$)
				Method	Timing		
surges, with a failing seawall, openings in the wave overtopping wall, and an inadequate drainage system in the village; buildings in Quatre Soeurs frequently flood during high tides.		1.3 Successful construction of physical interventions at each of the three sites.	gender sensitive way. 1.3 Physical works properly designed and constructed at each of the three sites, including: detached offshore submerged wave attenuation structures (sloped rock mounds); planting of mangroves; and,planting of beach crest vegetation at Mon Choisy; detached offshore submerged wave attenuation structures (sloped rock mounds); planting of beach				Travel 3,500 DSA 21,150 Workshops 8,000 Printing 3,000 Miscellaneous 3,000 Total 119,650 (in 2013) 1.3 International consultant (oversight) 49,500 National consultant (site supervision) 63,000 Travel 7,000 DSA 21,150 Riviere des Galets works Riviere des Galets works Riviere des Galets works 2,800,000 (2,000,000 for 60 metres of rock wave attenuation structure offshore — exposed site; 20,000 for

Outcomes	Outcome Targets	Outputs	Output Targets		/erification ne Level	Responsible Parties	Inputs & Cost (US\$)
				Method	Timing		, ,
			crest vegetation; repair and resloping of the seawall; sealing the wave-overtopping wall; and, development of a drainage scheme for the backshore at Riviere des Galets; planting of mangroves; reconstructing public buildings at risk on stilts at Quatre Soeurs.				beach crest vegetation; 400,000 for seawall repairs; 80,000 to close the wave over- topping wall; 300,000 to construct backshore drainage). Mon Choisy works 2,000,000 (1,950,000 for 100 metres of rock wave attenuation structures offshore — protected site; 20,000 for mangroves; 30,000 for beach crest vegetation) Quatre Soeurs works 800,000 (700,000 for demolition and reconstruction of coastal public buildings on stilts; 50,000 for mangrove plantation;

Outcomes	Outcome	Outputs	Output Targets	Means of V	/erification	Responsible Parties	Inputs &
	Targets				Outcome Level		Cost (US\$)
				Method	Timing		
		1.4 Analysis of data and development of recommendations on how the interventions can be adjusted for other vulnerable coastal locations in ROM.	1.4 Comprehensive data on the effectiveness of the structures at each of the three sites. 1.4 Recommendations for structural adjustments (location, design, materials, etc.) for interventions at other coastal sites in ROM.	Method	Timing		50,000 for solar panels and rainwater harvesting equipment). Printing 5,000 Miscellaneous 10,000 Total 5,755,650 (560,000 in 2013; 3,515,650 in 2014; 1,120,000 in 2015; 560,000 in 2016) 1.4 International consultant 33,000 National consultant 42,000 Travel 7,000 DSA 14,100 Workshops 8,000 Printing 2,000
							Miscellaneous 3,000 Total
							109,000
		1.5 Monitoring					(2015);
		programme	1.5 Monitoring				(2010),

Outcomes	Outcome Targets	Outputs	Output Targets	Outcom	Means of Verification Outcome Level		Inputs & Cost (US\$)
				Method	Timing		
Outcomes		designed, to include scoping of suitable parameters, including beach width and slope; depth of adjacent lagoonal sediments; wave height, period, and run-up; direction of nearshore currents, etc. 1.6 A targeted coastal process/weather event monitoring system in place	design report 1.6 A functional monitoring system in place.	Outcom	e Level	Responsible Parties	1.5 International consultants: 24,750 National consultants: 21,000 Travel: 3500 DSA: 11,925 Workshops: 6000 Printing: 2000 Misc: 2000 Total 71,175 (in 2012) 1.6 International consultants: 16,500 National consultants: 120,750 Travel: 13,500 DSA: 7050 Workshops: 8000 Monitoring equipment (procurement & maintenance):
							30,000 Printing: 4000 Misc: 5000 Total: 204,800 (85,300 in 2012; 119,500 in 2013).

Outcomes	Outcome	Outputs	Output Targets	/erification	Responsible	Inputs &	
	Targets			Outcom	ne Level	Parties	Cost (US\$)
				Method	Timing		
							Total for #1: US\$ 6,465,700
Outcome 2 (ATLAS Output) Reduced exposure at national level to climate-related hazards and threats Indicator Relevant threat and hazard information generated and disseminated to stakeholders on a timely basis Baseline (2010) = MMS provides warnings to shipping based on perceived wave climate, and cyclone warnings for the general populace, but this system does not anticipate rogue swell conditions.	By 2013, more than 3,400 people in current surge zones) are able to safely evacuate prior to future storm surge events (there are no people left in the surge zone when the surge hits).	2.1 Assessment of the current sea state monitoring systems (Mauritius Meteorological Services and Mauritius Oceanography Institute) and definition of required critical parameters and operational requirements for an early warning system installed and implemented (with links to early warning system for cyclones), with communication linkages established from level of National Coast Guard at Headquarters down to the level of coastal communities.	2.1 Assessment of the usefulness and practicality of the satellite data and the MMS system. 2.1 Parameters and analytical procedures for the early waning system defined. 2.2 Early warning system up and running and effective during future storm events, such that no people in vulnerable coastal areas are exposed to storm surges in the future.	Visits to the early warning system facility (expected to be in Mauritius Oceanography Institute, with connections to the MMS); review of the early warning logs. Interviews with coastal communities that have experienced surges, to confirm the effectiveness of the early warnings.	After each surge warning.	2. Ministry of Environment and Sustainable Development; Ministry of Public Infrastructure; Ministry of Local Government and Outer Islands; District Councils; Mauritius Meteorological Services; Mauritius Oceanography Institute.	2.1 International consultant 12,375 National consultant 7,875 Travel 3,500 DSA 5,405 Workshop 2,000 Miscellaneous 2,000 Total 33,155 (in 2012) 2.2 International consultant 16,500 National consultant 10,500 Travel 3,500 DSA 7,050 Workshops 4,000 Hardware for alarm 5,000 Staffing for alarm monitoring (cost support

Outcomes	Outcome Targets	Outputs	Output Targets	Means of V	Responsible Parties	Inputs & Cost (US\$)	
	rargets			Outcom Method	e Level Timing	Parties	Cost (OS\$)
				moniod	9		declining during programme period) 50,000 Printing 2,000 Miscellaneous 2,000
							Total 100,550 (30,000 in 2012; 75,550 in 2013) Total for #2: US\$ 133,705
Outcome 3 (ATLAS Output) Strengthened institutional capacity to reduce risks associated with climate-induced socioeconomic and environmental losses Indicators • No. of staff trained to respond to, and mitigate impacts of, climate-related events Baseline (2010) = public agencies are	By 2016, at least 300 people, at least half of them women, trained.	3.1 "Handbook on Coastal Adaptation" packaged as training modules for coastal communities, relevant Government agencies, and private sector stakeholders (such as hotel operators); training sessions delivered on a regular basis over the course of the project (at least twice annually).	3.1 Handbook complete, fully relevant to Mauritius coastal context, and used for coastal stakeholder and practitioner training twice per year over three years (at least 300 people, at least half of them women, formally trained).	Examination of site designs for coastal adaptation measures (at the project sites, and elsewhere). Monitoring of beach erosion rates at all sites with new coastal protection measures; post-surge observations in coastal villages. Review of applications	Annually, to the End of the programme. Annual field observations/ monitoring; field observations and interviews after each surge event. Annual review of applications and plans.	3. Ministry of Environment and Sustainable Development; Ministry of Housing and Lands; Ministry of Fisheries and Rodrigues; Beach Authority; Mauritius Oceanography Institute; Mauritius Meteorological Services; University of Mauritius; relevant NGOs.	3.1 International consultant 39,500 National consultant (also trainer) 63,000 Travel 7,000 DSA 14,100 Workshops 10,000 Printing 15,000 Training venues 12,000 Miscellaneous 4,000

Outcomes	Outcome	Outputs	Output Targets	Means of V	erification	Responsible	Inputs &
	Targets			Outcom	e Level	Parties	Cost (US\$)
				Method	Timing		
unclear on their obligations regarding management of climate change effects in the coastal zone, and the private sector and general populace do not know what options there are for coastal adaptation, nor how to initiate such measures in the most practical, costeffective manner.		3.2 Short course on Coastal Engineering designed and delivered (twice during programme period).	3.2 Coastal engineering short course designed and delivered (2x); at least 40 trainees certified.	and plans for new coastal adaptation measures and for new development in the ROM coastal zone.			Total 164,600 (100,600 in 2013; 21,334 in 2014, and 21.333 in each of 2015, 2016) 3.2 International consultant 33,000 National consultant (also co- trainer) 63,000 Travel 3,500 DSA 14,100 Workshops 6,000 Printing 5,000 Training venues 6,000 Miscellaneous 4,000 Total 134,600 (80,600 in 2013; 13,500 in each of 2014 and 2016) 3.3
		course on Cost-					International

Outcomes	Outcome	Outputs	Output Targets		/erification	Responsible Parties	Inputs &
	Targets				ne Level	Parties	Cost (US\$)
		Benefit Analysis of coastal adaptation measures designed and delivered (annually, over four years).	3.3 C-B Analysis course designed and delivered (4 x); at least 100 trainees certified.	Method	Timing		consultant 24,750 National consultant (also trainer) 42,000 Travel 3,500 DSA 10,575 Training venues 8,000 Printing 4,000 Miscellaneous 2,000 Total 94,825 (65,825 in 2013; 14,500 in 2014 and 7,250 in each of 2015, 2016) Total for #3: US\$ 394,025
Outcome 4 (ATLAS Output) Improved policies and regulations that promote and enforce resilience measures Indicators • No., type, and sector of policies introduced or adjusted to	All relevant policies, strategies, plans, and regulations are consistent in a) having a clear vision statement for adaptation in the coastal zone; b) in recognizing	4.1 A National Coastal Zone Adaptation that addresses all perceived climate change risks in the coastal zone of ROM over at least the next 20 years, with recommendations for supporting policies and	4.1 National Coastal Zone Adaptation Strategy in place which addresses all perceived climate change risks in the coastal zone over the next 20 years, with clear recommendations for appropriate	Review of the draft National Coastal Zone Adaptation Strategy, District Outline Schemes, and National Tourism Development Plan for references to relevant	At the end of Year 2 and the end of the programme. At the end of Year 3 and the	4.Ministry of Environment and Sustainable Development; Ministry of Finance and Economic Development; Ministry of Housing and Lands; Ministry of Fisheries and Rodrigues;	4.1 International consultant 49,500 National consultant 57,750 Travel 7,000 DSA 14,100 Workshops 12,000

	utcome	Outputs	Output Targets	Means of V	erification	Responsible	Inputs &
T	Targets			Outcom		Parties	Cost (US\$)
				Method	Timing		
change risks impactors Baseline (2010) = current year policies and clear regulations are inconsistent with regard to management of impactors coast over the	vernment itutional consibilities adaptation in coastal	4.2 A set of recommendations on best technical and institutional adaptation practices suitable for the coastal zone of ROM. 4.3 Definition of the required structure and	policies, regulations, and guidelines for adaptation. 4.1 District Outline Schemes (all 9) and the National Tourism Development Plan recognize spatial limitations and capacity limits related to climate change risks, and provide guidance on appropriate locations and designs for infrastructure. 4.2 A "toolbox" with the most appropriate technical, institutional regulatory, and economic instruments available for all coastal practitioners in ROM; recommendations feeding into the policy and regulatory review. 4.3 Clear recommendations on the structure	policies, strategies, plans, and regulations. Review of draft policies, strategies, plans, and regulations for clear reference to a 2060 vision, consistency in references to climate change effects in the coastal zone, and assurance that all stakeholder groups are addressed. Review of the proposed institutional structure and processes for coastal zone management.	end of the programme. At the end of Year 3 and the end of programme.	Ministry of Public Infrastructure; Beach Authority; Ministry of Tourism and Leisure; Ministry of Local Government and Outer Islands; District Councils.	Printing 2,000 Miscellaneous 2,000 Total 144,350 (in 2012) 4.2 International consultant 33,000 Travel 3,500 DSA 3,525 Workshop 2,000 Printing 2,000 Miscellaneous 2,000 Total 46,025 (in 2012) 4.3 International
		processes for one "clearinghouse" for	and processes of an oversight and				consultant 24,750

Outcomes	Outcome Targets	Outputs	Output Targets	Means of Verification Outcome Level		Responsible Parties	Inputs & Cost (US\$)
				Method	Timing	-	
		climate change oversight in the coastal zone of ROM (a unit or institution, or collection of individuals from various agencies, which is able to make final decisions on the climate appropriateness of future development projects; also having a follow-up enforcement capacity). 4.4 Recommendations for new economic instruments,	regulatory body that addresses all climate change issues in the coastal zone with jurisdictional clarity. 4.3 Eventual establishment of that body (whether through the ICZM Division in the Ministry or the Climate Change Division). 4.4 Clear analysis and recommendations for design and implementation of economic instruments that will facilitate public and private sector compliance with the best coastal adaptation practices.				National consultant 21,000 Travel 3,500 DSA 10,575 Workshops 8,000 Printing 3,000 Miscellaneous 2,000 Total 72,825 (in 2013) 4.4 International consultant 33,000 National consultant 26,250 Travel 3,500 DSA 14,100 Workshops 6,000 Printing 2,000 Miscellaneous 2,000 Total 86,850 (in 2013) Total for #4:

Outcomes	Outcome	Outputs	Output Targets		/erification	Responsible	Inputs &
	Targets				ne Level	Parties	Cost (US\$)
				Method	Timing		
							US\$ 350,050
Outcome 5 (ATLAS Output) Effective capturing and dissemination of lessons from the applied activities in the programme. Indicators • Capturing and dissemination of lessons learned.	By 2016, effective capturing and dissemination of lessons from the applied activities in the programme.	5.1 Handbook, training modules, and website content capturing best coastal adaptation practices for the Mauritius context.	5.1 . Handbook, training modules, and website content produced.	Review of government approvals for coastal zone adaptation measures and development schemes in coastal areas. Review of District and National Plans for inclusion of climate change risks in the	Annually, to the end of the programme. Annually, to the end of the programme. Annually, to the	5.Ministry of Environment and Sustainable Development; Ministry of Fisheries and Rodrigues; Ministry of Public Infrastructure; Beach Authority; Ministry of Local Government and Outer Islands; District Councils'	5.1 International consultant 16,500 National consultant 42,000 Travel 3,500 DSA 7,050 Workshops 6,000 Printing 8,000
Baseline (2010) = there is no consistent awareness nor understanding of the implications of climate change in the coastal zone; households, communities, and Government organizations do not factor into their plans and activities the possible climate change effects 50 years from now.		5.2 Dissemination of lessons learned from the programme with coastal stakeholders in other locations in the southern Indian Ocean.	5.2 Mauritian coastal practitioners able to disseminate lessons from the programme to other countries in the southern Indian Ocean and to examine the experiences in those countries.	coastal zone. Field observations of representative infrastructure and building development in the coastal zone.	end of the programme. Semi-annual field trips.	Mauritius Meteorological Services; Mauritius Oceanography Institute; University of Mauritius.	Miscellaneous 3,000 Total 86,050 (in 2013) 5.2 National consultant 31,500 Travel 48,000 DSA 37,600 Workshops 6,000 Printing 4,000 Miscellaneous 4,000 Total 131,100

Outcomes	Outcome	Outputs	Output Targets	Means of V		Responsible	Inputs &
	Targets			Outcom		Parties	Cost (US\$)
				Method	Timing		
							(43,700 in each of 2014, 2015, 2016)
		5.3 Interpretive signs and small-scale models of coastal processes designed and installed at each site, explaining the science of climate change and coastal processes (in lay terms), so that the linkages between weather, stability of coastal features, and adaptation measures are clear.	5.3 Interpretive models and signs 5.3. These sites marketed and visitor attendance recorded.				5.3 International consultant 33,000 National consultant 42,000 Travel 3,500 DSA 14,100 Model materials, signage, and operational costs 25,000 Printing 12,000 Miscellaneous
		5.4 Public awareness campaigns on climate change in the coastal zone designed and delivered, involving the Mauritian media (TV, radio, Internet).	5.4 Relevant public awareness campaigns designed and delivered to all coastal villages in the 23% of beaches at risk in Island of Mauritius.				6,000 Total 135,600 (in 2015) 5.4 International consultant 16,500 National consultant 31,500 Travel 3,500 DSA 7,050 Materials and

Outcomes	Outcome Targets	Outputs	Output Targets	Means of V Outcom		Responsible Parties	Inputs & Cost (US\$)
				Method	Timing		
Total Inputs (January	, 2012 — January 201	5.5 Priority ranking of vulnerable coastal sites established, to guide the order of future investment by the Government of Mauritius and the private sector.	5.5 All vulnerable coastal sites in ROM mapped, scaled, and assessed for importance and degree of risk to climate change in the future. 5.5 Replication of coastal adaptation measures initiated, with Government of Mauritius and private sector funding (at least three sites initiated before the end of the project using other sources of funding).				Printing 12,000 Airtime 50,000 Miscellaneous 5,000 Total 125,550 (70,550 in 2013; 18,334 in 2014 and 18,333 in each of 2015, 2016) 5.5 International consultant 16,500 National consultant 42,000 Travel 3,500 DSA 7,050 Workshops 8,000 Printing 4,000 Miscellaneous 2,000 Total 83,050 (in 2014) Total for 35: U\$\$ 561,350 U\$\$ 7,904,830
i otal iliputo (Januar)	2012 - January 201	')					σοψ 1,συ 4 ,σσυ

Total budget and workplan

		Y	r-1		Yr-2				Y	r-3			,	/r-4		yr -5					
	QR-1	QR-2	QR-3	QR-4	QR-1	QR-2	QR-3	QR-4	QR-1	QR-2	QR-3	QR-4	QR-1	QR-2	QR-3	QR-4	QR-1	QR-2	QR-3	QR-4	TOTAL
OUTCOME 1: Increased adaptive capacity within relevant dev	elopmen	nt and na	tural reso	ource sed	tors																BUDGET (USD)
Output 1.1 Detailed technical assessment to inform the design of coastal protection measures.			29775		17:	5650															205425
Output 1.2.: Technical design of coastal protection measures.							119650														119,650
Output 1.3: Vulnerable physical, natural and social assets strengthened in response to climate change.								560000		351	5650			11:	20000		560000				5755650
Output 1.4: Development of recommendations on how interventions in other vulnerable areas can be adjusted.													726	670			363	330			109000
Output 1.5: Monitoring programme designed																					
		71175																			71,175
Output 1.6: Installation of monitoring programme																					
				85300	29	9875			29	875			298	375			298	375			204,800
SUB TOTAL																					
				186,250				885,175			3,	545,525			1,:	222,545			6	26,205	6,465,700

OUTCOME 2: Reduced exposure at national level to clin		nd threats	S				
Output 2.1: Assessment report of the current sea state monitoring							
systems and recommendations for operational requirements of							
EWS	33155						33155
Output 2.2: EWS installed		70550	15000	10000	5000		100,550
SUB TOTAL		103,705	15,000	10,000	5,000	0	133,705

OUTCOME 3: Strengthened institutional capacity to reduce risks associated with climate-induced socioeconomic and environmental losses												
Output 3.1: Handbook on good CCA practice packaged as training modules developed		10	00600			21334		21333	21333		164600	
Output 3.2: Short course on coastal engineering designed and delivered (twice during programme period).			107600		13500				13500		134600	
Output 3.3: Course on CBA of coastal adaptation measures designed and delived (annually over 4 years)			65825	7250		7250		7250	7250		94825	
SUB TOTAL	0	2	74025		49334	1	28	3583		42083	394025	

OUTCOME 4: Improved policies and regulations that pro	omote and enfo	rce resilience m	neasures					<u> </u>
Output 4.1: A national coastal zone adaptation strategy developed	144	350						14435
Output 4.2: A set of recommendations for best practice and								
institutional adaptation practices suitable for coastal zone		46025						4602
Output 4.3: Creation of a climate change 'clearing house' to guide								
the climate appropriateness of development projects and have enforcement capacity.			72825					7282
Output 4.4: Recommendation for new economic instruments								
developed.			86850					86850
SUB TOTAL								
	400	275		450075				350,050
	190	375		159675	0	0	Ü	

OUTCOME 5: Effective capturing and dissemination of lessons learn	ned					
Output 5.1: Handbook and website content capturing best coastal adaptation practices for RoM.		86050				8605
Output 5.2: Dissemination of lessons learned regionally						
		32775	32775	32775	32775	131,10
Output 5.3: Interpretive signs and small-scale models of coastal						
processes designed and installed at each site explaining the science beind CC and the adaptation measure.			135600			135,600
Output 5.4: Public awareness campaigns designed and delivered						
involving the media.		70550	18334	18333	18333	125,55
Output 5.5: Priority ranking of vulnerable coastal sites established						
to guide the order of future investments.			83050			83,05
SUB TOTAL						
	0	189,375	269,759	51,108	51,108	561,350
EXECUTION COSTS	82,000	93,000	100,000	108,000	117,000	500,000
GRAND TOTAL	562,330	1,616,250	3,974,618	1,415,236	836,396	8,404,830

OUTCOME 1: Increased adaptive capacity within relevant development and natural resource sectors

	Amount Year 1 (USD)		Amount Year 2 (USD)		Amount Year 3 (USD)		Amount Year 4 (USD)		An	nount Year 5 (USD	Total (USD)	See Budget Note:
International Consultants	\$	55,500.00	\$	109,500.00	\$	49,500.00	\$	22,000.00	\$	11,000.00	\$ 247,500.00	1A
National Consultants	\$	47,250.00	\$	111,375.00	\$	88,875.00	\$	53,875.00	\$	39,875.00	\$ 341,250.00	1B
Travel expenses	\$	19,000.00	\$	12,000.00	\$	7,000.00	\$	4,700.00	\$	2,300.00	\$ 45,000.00	1C
DSA	\$	21,700.00	\$	43,100.00	\$	21,150.00	\$	9,500.00	\$	4,600.00	\$ 100,050.00	1D
Local transportation	\$	800.00	\$	4,200.00							\$ 5,000.00	1E
Workshops	\$	14,000.00	\$	8,000.00			\$	5,300.00	\$	2,700.00	\$ 30,000.00	1F
Supplies & equipment	\$	24,000.00	\$	589,000.00	\$	3,368,000.00	\$	1,124,170.00	\$	563,730.00	\$ 5,668,900.00	1G
Miscellaneous	\$	4,000.00	\$	8,000.00	\$	11,000.00	\$	3,000.00	\$	2,000.00	\$ 28,000.00	1H
Total Outcome 1 AF	\$	186,250.00	\$	885,175.00	\$	3,545,525.00	\$	1,222,545.00	\$	626,205.00	\$ 6,465,700.00	

OUTCOME 2: Reduced exposure at national level to climaterelated hazards and threats

Total Outcome 2 AF	\$ 103,705.00	\$ 15,000.00	\$ 10,000.00	\$ 5,000.00	\$ - 133,705.00	
Miscellaneous	\$ 4,000.00				\$ 4,000.00	2G
Supplies & equipment/operations	\$ 27,000.00	\$ 15,000.00	\$ 10,000.00	\$ 5,000.00	\$ 57,000.00	2F
Workshops	\$ 6,000.00				\$ 6,000.00	2E
Local transportation						
DSA	\$ 12,455.00				\$ 12,455.00	2D
Travel expenses	\$ 7,000.00				\$ 7,000.00	2C
National Consultants	\$ 18,375.00				\$ 18,375.00	2B
International Consultants	\$ 28,875.00				\$ 28,875.00	2A

OUTCOME 3: Strengthened institutional capacity to reduce risks associated with climate-induced socioeconomic and environmental losses

International Consultants	\$ 24,750.00	\$ 72,500.00				\$ 97,250.00	3A
National Consultants	\$ 22,000.00	\$ 84,000.00	\$ 22,834.00	\$ 16,333.00	\$ 22,833.00	\$ 168,000.00	3B
Travel expenses	\$ 3,500.00	\$ 10,500.00				\$ 14,000.00	3C
DSA	\$ 10,575.00	\$ 28,200.00				\$ 38,775.00	3D
Local transportation							
Workshops		\$ 12,000.00	\$ 17,000.00	\$ 11,000.00	\$ 17,000.00	\$ 57,000.00	3E
Supplies & equipment	\$ 4,000.00	\$ 5,000.00				\$ 9,000.00	3F
Miscellaneous	\$ 1,000.00	\$ 3,250.00	\$ 2,250.00	\$ 1,250.00	\$ 2,250.00	\$ 10,000.00	3G
						\$ -	
Total Outcome 3 AF	\$ 65,825.00	\$ 215,450.00	\$ 42,084.00	\$ 28,583.00	\$ 42,083.00	\$ 394,025.00	

OUTCOME 4: Improved policies and regulations that promote and enforce resilience measures

Total Outcome 4 AF	\$ 190,375	\$ 159,675	\$ -	\$ -	\$ -	\$ 350,050	
Miscellaneous	\$ 4,000	\$ 4,000				\$ 8,000	4G
Supplies	\$ 4,000	\$ 5,000				\$ 9,000	4F
Workshops	\$ 14,000	\$ 14,000				\$ 28,000	4E
Local transportation							
DSA	\$ 17,625	\$ 24,675				\$ 42,300	4D
Travel expenses	\$ 10,500	\$ 7,000				\$ 17,500	4C
National Consultants	\$ 57,750	\$ 47,250				\$ 105,000	4B
International Consultants	\$ 82,500	\$ 57,750				\$ 140,250	4A

OUTCOME 5: Effective capturing and dissemination of lessons learned

Total Outcome 5 AF	\$ -	\$ 189,375	\$ 269,759	51,108	51,108	561,350	
				\$	\$	\$	
Miscellaneous		\$ 8,000	\$ 9,334	\$ 1,333	\$ 1,333	\$ 20,000	5G
Supplies & equipment		\$ 32,000	\$ 55,000	\$ 14,000	\$ 14,000	\$ 115,000	5F
Workshops		\$ 7,500	\$ 9,500	\$ 1,500	\$ 1,500	\$ 20,000	5E
Local transportation							
DSA		\$ 23,500	\$ 30,550	\$ 9,400	\$ 9,400	\$ 72,850	5D
Travel expenses		\$ 19,000	\$ 19,000	\$ 12,000	\$ 12,000	\$ 62,000	5C
National Consultants		\$ 66,375	\$ 96,875	\$ 12,875	\$ 12,875	\$ 189,000	5B
International Consultants		\$ 33,000	\$ 49,500			\$ 82,500	5A

EXECUTION COSTS

	Amount Year 1 (USD)	Amount Year 2 (USD)	Amount Year 3 (USD)	Amount Year 4 (USD)	Amount Year 5 (USD	Total (USD)	See Budget Note:
	\$	\$	\$	\$	\$	\$	
Project Manager/Engineer	48,000.00	53,000.00	58,000.00	64,000.00	70,000.00	293,000.00	6A
	\$	\$	\$	\$	\$	\$	
Project Assistant	18,000.00	20,000.00	22,000.00	24,000.00	27,000.00	111,000.00	6B
Scientific Advisor/Technical	\$	\$	\$	\$	\$	\$	
Advisor	16,000.00	20,000.00	20,000.00	20,000.00	20,000.00	96,000.00	6C
	\$	\$	\$	\$	\$	\$	
Total Execution Costs	82,000.00	93,000.00	100,000.00	108,000.00	117,000.00	500,000.00	

Budget Note	Description of cost item
1A	A total of 310 man days for the 6 consultants at an average rate \$ 800 per day.
1B	6 national consultants will provide 68 man months at an average rate of \$ 5000 per
	month, for works inclusive of the supervision at the 3 selected sites.
1C	A total of 26 trips for the 6 International Consultants at an average of \$ 1,750 per trip.
1D	A total of 380 days provided at an average rate of \$265 per day for the 6 International
	Consultants
1E	Costs associated with land and sea transport for site visits for the oversight of the
	works at the 3 selected sites.
1F	15 workshop sessions at \$ 2,000 each, inclusive of venue.
1G	A total of \$5,600,000 allocated for the works at the 3 selected sites (10% year 2013;
	60% year 2014; 20% year 2015 and 10% year 2016).
	\$ 30,000 for monitoring equipment.
	\$ 20, 000 for oceanographic gear leasing.
	The remaining cost is for printing of materials associated with this outcome and
177	dissemination.
1H	Costs associated with stationeries, communication and site visits (not related to works
	at the 3 selected sites).
2.4	A total of 26 man days for the 2 consultants at an average rate \$ 900 man day
2A	A total of 36 man days for the 2 consultants at an average rate \$ 800 per day.
2B 2C	Two national consultants will provide 72 man days at an average rate of \$ 255 per day.
2D	2 trips for each of the 2 International Consultants at an average of \$ 1,750 per trip. A total of 47 days provided at an average rate of \$265 per day for the 2 International
2D	Consultants
2E	3 workshop sessions at \$ 2,000 each, inclusive of venue.
2F	\$ 5,000 for alarm system hardware, \$ 50,000 monitoring staff and \$ 2,000 for printing
	materials.
2G	Costs associated with transport for site visits, monitoring, stationeries and
	communication.
3A	A total of 122 man days for the 2 consultants at an average rate \$ 800 per day.
3B	Two national consultants who will assist the International Consultants for the
	preparation of the training courses provided under this outcome and will also act as co-
20	trainers. They will provide 660 man days at an average rate of \$ 255 per day.
3C	A total of 6 trips for the 2 International Consultants at an average of \$ 1,750 per trip.
3D	A total of 146 days provided at an average rate of \$265 per day for the 2 International
20	Consultants
3E	8 workshop sessions at \$ 2,000 each. A cost of \$ 26,000 is provided for training
	Venues. This item also includes \$ 15,000 for the printing of handbooks on coastal adaptation
	This item also includes \$ 15,000 for the printing of handbooks on coastal adaptation for the training of at least 300 stakeholders and practitioners.
	for the training of at least 500 stakeholders and practitioners.
3F	This is related to the printing of materials associated with the short course on coastal
J.	This is related to the princing of materials associated with the short course on coastal

	engineering delivered 2 times (40 participants) and on cost benefit analysis, delivered 4 times (100 participants).
3G	Costs associated with transport for visits to monitor beach erosion at all sites, stationeries and communication.
4A	A total of 175 man days for the 4 consultants at an average rate \$ 800 per day. This includes inputs from home based.
4B	A total of 412 man days at an average rate of \$ 255 per day has been earmarked for the three national consultants working on this outcome.
4C	10 trips for each of the 4 International Consultants at an average of \$ 1,750 per trip.
4D	A total of 160 days provided at an average rate of \$265 per day for the 4 International Consultants
4E	14 workshop sessions at \$ 2,000 each, inclusive of venue.
4F	This is related to the printing of materials associated with this outcome.
4G	Costs associated with transport, stationeries and communications.
5A	A total of 103 man days for the 4 consultants at an average rate \$ 800 per day.
5B	5 national consultants will provide 740 man days at an average rate of \$ 255 per day.
5C	8 trips for each of the 4 International Consultants at an average of \$ 1,750 per trip. \$ 31,500 is provided for 1 national consultant and 4 Mauritian coastal practitioners to visit Southern Indian Ocean Countries to disseminate lessons learnt and examine these countries' experiences.
5D	A total of \$ 35,250 is earmarked for 133 days for the 4 International Consultants at an average rate of \$265 per day. \$ 37,600 is provided for 1 national consultant and 4 Mauritian coastal practitioners to visit Southern Indian Ocean Countries (average \$ 270 per day for 28 days per participant).
5E	10 workshops sessions at \$ 2,000 each, inclusive of rental of venue.
5F	\$ 40,000 for printing of materials inclusive of public awareness campaigns. \$ 50,000 for airtime (awareness campaign over the project duration period). \$ 25,000 for procurement and installation of interpretive models and signages at the 3 coastal sites
5G	Costs associated with transport, stationeries and communications.
6A	The initial monthly fee for the Project Manager/Engineer is \$ 4,000 per month, including transport. An annual increment of 10% is accounted for each of the consecutive years.
6B	The initial monthly fee for the Project Assistant is \$ 1,500 per month, including transport. An annual increment of 10% is accounted for each of the consecutive years
6C	The fee for the Scientific Advisor/Technical Advisor is on an annual basis.

Disbursement schedule

The disbursement schedule to use for the AF funds is as follows: AF Trustee transfers the funds to UNDP in 5 tranches based on the following time-bound milestones. All figures in US Dollars.

	Upon agreement	Jan-12	Oct-12	Oct-13	Oct-14	Oct-15	Total
Project fu	ınds	562 330	1 616 250	3 974 618	1 415 236	836 396	8 404 830
IA fee	285 764	28 678.81	82 428.69	202 705.36	72 176.98	42 656.16	714 410
Total	285 764	591008.81	1 698678.69	4 177323.36	1 487412.98	879052.16	9 119 240
	Transferred by trustree in a single tranche		Transferred by trustee in 4 tranches				

PART IV: ENDORSEMENT BY GOVERNMENT AND CERTIFICATION BY THE IMPLEMENTING ENTITY

A. RECORD OF ENDORSEMENT ON BEHALF OF THE GOVERNMENT⁴¹ Provide the name and position of the government official and indicate date of endorsement. If this is a regional project/programme, list the endorsing officials all the participating countries. The endorsement letter(s) should be attached as an annex to the project/programme proposal. Please attach the endorsement letter(s) with this template; add as many participating governments if a regional project/programme:

Mr Ali Mansoor	Date: August 11 2011
Financial Secretary	
Ministry of Finance and Economic	
Development	

B. IMPLEMENTING ENTITY CERTIFICATION Provide the name and signature of the Implementing Entity Coordinator and the date of signature. Provide also the project/programme contact person's name, telephone number and email address

I certify that this proposal has been prepared in accordance with guidelines provided by the Adaptation Fund Board, and prevailing National Development and Adaptation Plans and subject to the approval by the Adaptation Fund Board, understands that the Implementing Entity will be fully (legally and financially) responsible for the implementation of this project.

76

³⁵ Each Party shall designate and communicate to the Secretariat the authority that will endorse on behalf of the national government the projects and programmes proposed by the implementing entities.

Annex 1 : UNDP Fees for Support to Adaptation Fund Project: (4541: Climate Change Adaptation Programme in the Coastal Zone of Mauritius)

Stage	UNDP Services	UNDP Fee (8.5%)
Identification, Sourcing and Screening of Ideas	Provide information on substantive issues in adaptation associated with the purpose of the Adaptation Fund (AF). Engage in upstream policy dialogue related to a potential application to the AF. Verify soundness and potential eligibility of identified idea for AF.	\$35,720.5 (5%)
Feasibility Assessment / Due Diligence Review	Provide up-front guidance on converting general idea into a feasible project/programme. Source technical expertise in line with the scope of the project/programme. Verify technical reports and project conceptualization. Provide guidance on AF Board expectations and requirements. Provide detailed screening against technical, financial, social and risk criteria and provide statement of likely eligibility against AF requirements. Assist in identifying technical partners. Validate partner technical abilities. Obtain clearances from AF.	\$107,161.5 (15%)
Development & Preparation	Provide technical support, backstopping and troubleshooting to convert the idea into a technically feasible and operationally viable project/programme. Source technical expertise in line with the scope of the project/programme needs. Verify technical reports and project conceptualization. Provide guidance on AF expectations and requirements. Verify technical soundness, quality of preparation, and match with AF expectations. Negotiate and obtain clearances by AF. Respond to information requests, arrange revisions etc.	\$142,882 (20%)
Implementation	Technical support in preparing TORs and verifying expertise for technical positions. Participate, guide and train project teams on setting up operational plan for implementation of the project during inception phases of the approved project. Verification of technical validity / match with AF expectations of inception report. Provide technical information as needed to facilitate implementation of the project activities. Provide advisory services as required. Provide technical support, participation as necessary during project activities. Provide troubleshooting support if needed. Undertake a minimum of one technical support and oversight visit per year. Provide additional support and oversight missions as necessary. Provide technical monitoring, progress monitoring, validation and quality assurance throughout. Allocate and monitor Annual Spending Limits based on agreed	\$321,484.5 (45%)

Stage	UNDP Services	UNDP Fee (8.5%)
	workplans. Return unspent funds to AF.	
Evaluation and Reporting	Provide technical support in preparing TOR and verifying expertise for technical positions involving evaluation and reporting. Participate in briefing / debriefing. Verify technical validity / match with AF expectations of all evaluation and other reports Undertake technical analysis, validate results, compile lessons. Disseminate technical findings	\$107,161.5 (15%)

Annex 2: MINISTRY OF ENVIRONMENT & SUSTAINABLE DEVELOPMENT

ADAPTATION BOARD FUND – COASTAL ZONE MANAGEMENT PROJECT PROPOSAL CONSULTATIVE MEETING WITH PRIVATE SECTOR NOTES OF MEETING

Date: Tuesday 28 June 2011

Time: 10.00 hrs

Venue: 3th Floor, Conference Room, Ministry of Environment and Sustainable Development,

Ken Lee Tower, Barracks Street, Port Louis

Were present:

Mr. P.Kallee	Deputy Director, Ministry of Environment and SD (Chairperson)
Mr. J. Seewoobaduth	Divisional Environment Officer, Climate Change Division, Ministry
	of Environment and SD
Mr. R. Beedassy	Divisional Environment Officer, Integrated Coastal Zone
	Management Division, Ministry of Environment and SD
Mr. N. Mungroo	Senior Analyst, Ministry of Finance & Economic Development
Miss N. Jeenally	Technical Officer, Ministry of Fisheries and Rodrigues
Mr. C. Dookhun	Surveyor, Tourism Authority
Mr. M. Desha	National Climate Change Coordinator, UNDP CO
Mr. B. Mungroo	President, Association des Hotels De Charme
Mr. L. Ross	Director, Magic Sun Tours (Vice President, Association des Hotels
	De Charme)
Mr. S. Persand	Director, CLAMS Ltd
Mr. R. Bheeroo	Director, Coastal Specialist Ltd
Mr. R. Samonahko	Director, Jaufeerally Enterprise Ltd
Mrs. G.Samonahko	Director, West Coast Consulting
Mr. C. Chutoori	Director, Dagon Ingenieur Conseil Ltee
Mr. A. Ramah	Project Director, GIBB
Mr. P. Fon Sing	Project Manager, Jade Group
Ms B. Padaruth	Engineer, GIBB
Mr. A. Koenig	Contract Manager, General Construction Co. Ltd
Ms. C. Seenyen	EIH Coordinator, Scene-Ries Consult Ltd.
Mr. Y. Chanwan	Estimator, Gamma Civic Ltd.
Mr. V. Rambaran	Representative, Vassant Enterprise Ltd.
Mrs R. Sadayen	Environment Officer, Integrated Coastal Zone Management Division,
	Ministry of Environment and SD
Mrs. B. A. Golamaully	Environment Enforcement Officer, Climate Change Division,
	Ministry of Environment and SD
Miss N. Roopaye	Trainee, Climate Change Division, Ministry of Environment and SD
Mr. R. Luximon	Environment Officer, Climate Change Division, Ministry of
	Environment and SD (Secretary)

Absent with apology:

Representative, Bhunjun & Sons

Representative, Association des Hôteliers et Restaurateurs (AHRIM)

Representative, J&B Contractor Co. Ltd.

1. Opening of meeting

- (i) The Chairman welcomed the members and thanked them for their presence and participation in the consultative meeting. He informed that the consultative meeting was organised with the purpose to raise awareness on the impacts of climate change affecting the Republic of Mauritius and to discuss the involvement of the private sector in the proposed 'Climate Change Adaptation Programme in the Coastal Zone of Mauritius'. This project is being finalised for resubmission to the Adaptation Fund Board, a body set up under the Kyoto Protocol, for funding of same. He also recalled that a copy of the project proposal in question was circulated to members from the private sector.
- (ii) The Chairman emphasised the good partnership and collaboration which already exists between the Government and the Private Sector with regard to the implementation of national projects in Mauritius. He added that the Private Sector as well as other relevant stakeholders were being approached again, to collaborate in this proposed climate change adaptation project in question.

2. Presentation of the project

- (i) Mr. J. Seewoobaduth made a PowerPoint presentation of the proposed project, highlighting the questions that were important to consider.
 - a) In his introductory remark, Mr. J. Seewoobaduth emphasised that the consultative meeting should not be considered as a pre-bid meeting with the private sector, but instead to discuss the involvement of the latter in the project. He explained the project, indicating the rational, justification and methodology adopted to choose the demonstration sites.
 - b) He added that the active involvement of the private sector would be important, so as to ensure the project sustainability and enhance the project's outcomes and its future scaling-up through replication at other low lying and vulnerable sites.
 - c) A copy of the presentation is given at Annex.

3. Outcomes of the consultative meeting

(i) The representatives of the Private Sector showed their deep appreciation regarding the proposed involvement of different sectors to address the issue of climate change,

which is one of the most important and common challenges to the coastal zone and other related sectors.

- (ii) The representatives fully supported the implementation of the adaptation project and indicated that they would actively collaborate towards its success.
- (iii) Members also raised concern that the hotels which were located in the coastal zone were low lying and were being affected by sea level rise. They informed that floods have already been occurring during sea surges and that the rise in sea level would affect the hotel even more in the future, thus affecting their businesses. They informed that the demonstration activities would benefit through the innovative approaches being mentioned, which could eventually be replicated at other areas. Such demonstration approach adopted in the project would also eventually result in a change in mindset of the hoteliers towards buildings more climate resilient coastal infrastructures in the future.
- (iv) Some of the members emphasised that their companies have already been involved in adaptation projects in the coastal zone. They had invested money to protect the shorelines from accentuating erosion and flooding. Such initiatives took place at Trou aux Biches, which is adjacent to Mon Choisy. The Director of the Coastal Specialist Ltd who also represented the Casuarina Hotel (a private touristic company) indicated that the company was investing substantially in shoreline protection works on the Public Beach of Trou aux Biches to the tune of Rupees 18 millions (about USD 600,000). In that case, new technology and equipment were being used by the private sector, to ensure the climate change resilience of the adjoining public beach.
- (v) Some representatives also indicated that their clients are aware that climate change was in fact contributing to the degradation on the coasts. However, they would need to take long term measures rather than short term ones. The members agreed that they can contribute as part of this project towards raising awareness and further contribute during the design, implementation and supervision of works.
- (vi) Members emphasised that there were existing local capabilities to implement adaptation projects locally, using technologies which were already being implemented in other parts of the world, as well as those new ones being presently implemented.
- (vii) Members were favourable towards the sharing of knowledge and best practices. They indicated that they could provide inputs through dissemination of know how, promote best use/practices and assist in maintenance of the demonstration/replication activities.
- (viii) Members informed that they were getting some problems to build and run their businesses in a climate-sensitive way. They proposed that certain policy measures need to be made flexible to enhance adaptation to climate change. They welcomed that this aspect will be considered in this project.

- (ix) As regard the priorities and needs in relation to adaptation to climate change, and how the Government could help, the members informed that the social dimension need to be carefully handled and given due consideration.
- (x) The stakeholders also proposed that there is room for enhancement of such projects in the future, through consideration of other sectors including watershed management and agriculture management in the coastal zone. They also emphasised the requirement of a private sector representative to participate in the steering committee that would be eventually set up to follow on the implementation of the project. The Committee agreed to this proposal.
- (i) The President of the Association des Hotels de Charmes circulated a copy of the document entitled 'Environmental Management Best Practices Implementation Manual' which was prepared by his Association, with a view to encourage good environmental practices and climate change resiliency related practices at the levels of hotels.

4. End of meeting

- (i) On behalf of the Ministry of Environment & SD, the Chairman thanked the members for their active participation in this consultative process.
- (ii) Members were given till Friday 1st July 2011 to submit any further views.
- (iii)The consultative meeting ended at 11.50 hours, with members acknowledging the very interactive nature of the meeting between the Public and Private Sector and hoping to see the implementation of the coastal adaptation project soon.

Annex 3: MINISTRY OF ENVIRONMENT & SUSTAINABLE DEVELOPMENT

Climate Change Adaptation Programme in the Coastal Zone of Mauritius

Notes of Meeting of Consultative Meeting held on Thursday 24 March 2011 at 16.30 hrs. in the Community Centre at Quatre Soeurs.

5. Were present:

Honourable S.	Parliamentary Private Secretary.
Moutia	3rd Member for Constituency No. 11 – Vieux Grand Port & Rose Belle.
	(Chairperson)
Dr The	Minister of Foreign Affairs, Regional Integration and International Trade.
Honourable A.	
Boolell,	First Member for Constituency No. 11, Vieux Grand Port and Rose Belle.
GOSK, MP	
Honourable M. K.	2nd Member for Constituency No. 11 Vieux Grand Port and Rose Belle.
Seeruttun, MP	
Mr. P. Kallee	Deputy Director of Environment, Ministry of Environment & SD
Mr. J.	Divisional Environment Officer, Ministry of Environment & SD
Seewoobaduth	
Mrs. S. Sadayen	Environment Officer, Ministry of Environment & SD
Mr. D. Gunnoo	Town and Country Planning Officer, Ministry of Housing and Lands
Mr. D. Rumjeet	Scientific Officer, Ministry of Fisheries and Rodrigues
Mr. G. Surnam	Principal Health Inspector, Grand Port Savanne District Council
Mr. M. Persunnoo	S. C. D.O., Sugar Industry Labour Welfare Fund
Mr. R. Kissensing	C.S.O., Sugar Industry Labour Welfare Fund
Mr. L. Bhundhoo	Sugar Industry Labour Welfare Fund
Mr. A. Booluck	Village Councilor of Quatre Soeurs / Deux Freres area
Mr. A. Mahadao	Village Councilor of Quatre Soeurs/ Deux Freres area
Mr. S. Audit	Representative of planters of Quatre Soeurs/ Deux Freres area
Mr. C. Lutchmee	Fisherman, Quatre Sœurs / Deux Freres area
Mr. I. Lutchmee	Fisherman, Quatre Soeurs / Deux Freres area
Mr. S. Govin	Fisherman, Quatre Soeurs / Deux Freres area
Mr. S. Kadher	Resident of Quatre Soeurs / Deux Freres area
Mr. O. Poyroo	Resident of Quatre Soeurs / Deux Freres area
Mr. Katwaroo	Resident of Quatre Soeurs / Deux Freres area
Mrs. M. Luce	Resident of Quatre Soeurs / Deux Freres area
Rugbar	
Mrs. M.	Resident of Quatre Soeurs / Deux Freres area
Mooneeram	
Mr. C. Soomirtee	Resident of Quatre Soeurs / Deux Freres area
Mr. M. Kariman	Resident of Quatre Soeurs / Deux Freres area

Mr. H. Beesun	Resident of Quatre Soeurs / Deux Freres area
Mr. D. Parag	Resident of Quatre Soeurs / Deux Freres area
Mr. D. Botte	Resident of Quatre Soeurs / Deux Freres area
Mr. E. Savitree	Resident of Quatre Soeurs / Deux Freres area
Mr. D. Malaree	Resident of Quatre Soeurs / Deux Freres area
Mr. A.	Resident of Quatre Soeurs / Deux Freres area
Tacoorparsad	
Mr. F. Mangar	Resident of Quatre Soeurs / Deux Freres area
Mr. C. Dewan	Resident of Quatre Soeurs / Deux Freres area
Mr. O. Sanksee	Resident of Quatre Soeurs / Deux Freres area
Mrs. S. Greedhary	Resident of Quatre Soeurs / Deux Freres area
Mr. R. Luximon	Environment Officer, Ministry of Environment & SD (Secretary)

6. Pre-meeting

(i) 3 short films related to climate change were shown to the people present.

7. Opening of meeting

- (iii) Honourable S. Moutia welcomed the inhabitants and partners and thanked them for their presence in the consultative meeting. He also thanked the Ministry of Environment & Sustainable Development for having organised the consultative meeting.
- (iv) The Chairperson indicated that the purpose of the consultative meeting was to secure the views of the stakeholders of Quatre Soeurs area and their no objection, in the context of the proposed 'Climate Change Adaptation Programme in the Coastal Zone of Mauritius' project.
- (v) He emphasised the Government's concerns regarding our vulnerabilities to the impacts of climate change in the Republic of Mauritius.
- (vi) Mr. P. Kallee thanked the three Honourable Members of the Constituency No. 11 for their participation and interest. He also thanked the villagers of Quatre Soeurs and Deux Freres, the representatives of the Ministries and the Grand Port Savanne District Council for their kind presence. He indicated that the aim of the consultation was to allow the direct participation of the villagers in realising a project under a climate change adaptation programme and to own it.

8. Presentation of the project

- (ii) Mr. J. Seewoobaduth made an illustrative presentation entitled 'Climate Change Adaptation Programme in the Coastal Zone of Mauritius Proposed Demonstration Activities at Quatre Soeurs Village'.
- (iii) Mr. J. Seewoobaduth highlighted that the objective of the proposed project was to increase the climate resilience of local communities and their livelihoods in the coastal

areas in Mauritius. He mentioned that adaptation measures would be implemented to protect currently vulnerable coastal ecosystem and community features to the impacts of climate change. Three priority sites (including Quatre Soeurs) have been chosen for the Island of Mauritius. He also pointed out the main reasons for choosing Quatre Soeurs were:

- a) The low elevation of the village, and its liability to flooding during surges and heavy sea conditions.
- b) The threats posed by sea level rise on the livelihood of the fishermen and farmers communities of the village.
- c) The project would help to build resilience against the impacts of climate change.
- d) On and above, the willingness and enthusiasm of the inhabitants was one of the key determinations in the choice.
- (iv) Mr. J. Seewoobaduth indicated that activities to the tune of about 24 Million Mauritian Rupees have been proposed for the Quatre Soeurs area. He requested the inhabitants to fully support the proposed project and to actively participate during its implementation. He also added that the lessons learnt would be eventually replicated to other similar sites around Mauritius and Rodrigues.
- (v) A copy of the presentation is given at Annex.

9. Address made by the other elected members of the Constituency No. 11

- (i) Dr The Honourable A. Boolell, GOSK, MP and Hon M. K. Seeruttun, MP also addressed the audience, reiterating the concern of the Prime Minister regarding the climate change impacts in Mauritius. Dr A. Boolell added that he formed part of a delegation led by the Prime Minister at the 15th Conference of Parties of the United Nations Framework Convention on Climate Change. Adaptation to climate change is vital to Mauritius, and to the region of Quatre Soeurs and Deux Freres. They thanked the Ministry of Environment & SD and also the AFB for considering this important initiative.
- (ii) Dr A. Boolell also mentioned that just like in the case of the Republic of Maldives, certain islets may disappear, hence the need to take urgent remedial measures to adapt to climate change.
- (iii) The Honourable Members indicated that they were in favour of the climate change adaptation project. They requested that in view of the vulnerability of the area, the proposed climate change adaptation project be carried out urgently.

10. Site visit at Quatre Sœurs and Deux Freres

(i) The Honourable Members and members of the audience, including representatives of the Ministries and the District Council effected a site visit at Quatre Soeurs and Deux Freres. Some 25 other Quatre Soeurs and Deux Freres inhabitants were also met on site.

- (ii) The Honourable Members, supported by the inhabitants present, indicated that the shoreline at Quatre Soeurs and Deux Freres were affected by sea level rise and frequent flooding. They requested for the construction of raised buildings on stilts, which could be used as an emergency 'refuge centre' in case of floodings, along with the other suggested measures in the proposal.
- (iii) Honourable S. Moutia also indicated that any additional facilities could be considered with some funds available from the National Development Unit's budget.

11. Outcomes of the consultative meeting

- (i) The villagers called for quick implementation of the proposed project. They raised concern regarding the climate change related problems such as flash floods which were affecting their livelihoods and security. They indicated that the frequency of flood events has increased during the recent years and proposed that the project should include the construction of drains, to alleviate the flood problem in the area of Quatre Soeurs and Deux Freres.
- (ii) The representatives of the Ministry of Housing and Lands, Ministry of Fisheries and Rodrigues and of the Grand Port Savanne District Council expressed their no objection for the implementation of the proposed project in the Quatre Soeurs area.
- (iii) The setting up of a team comprising local inhabitants was also proposed to monitor the project, during the implementation phase.

12. End of meeting

- (i) On behalf of the Ministry of Environment & SD, Mr. P. Kallee thanked the Honourable Members and all the audience for their active participation in this consultative process.
- (ii) The consultative meeting and site visit ended at 18.45 hours, with a sign of relief and satisfaction by the stakeholders present. The inhabitants thanked the authorities to have heard their call for adaptation to climate change.

Annex 4: Emails and letters of support from the private sector



----- Original Message -----From: Bissoon Mungroo To: abuchoo@mail.gov.mu Cc: rluximon@gmail.gov.mu

Sent: Thursday, June 30, 2011 2:36 PM

Subject: Coastal Zone Management Project to the Adaptation Fund Board - Private Sector

Dear Madam,

Thank you for your mail dated 29/6/11 regarding the climate change meeting.

As you are aware, we had submitted a report on our action already undertaken by our Association. We are committed to work in close collaboration with your Ministry for the welfare of all the Mauritian.

Climate change has an effect on all our members of Association starting for Erosion to Water Shortage.

Yours faithfully Bissoon Mungroo President of AHC

Coastal Zone Management Project Proposal to the Adaptation Fund Board - Involvement of the Private Sector

Name: Sharveen PERSAND

Company: CLAMS Ltd

Contact details: spersand@gmail.com, 4925213

Questions:

1. What are your views on this project?

Answer: It is appreciated that such project is being put forward with the use of new technology and designs being contemplated. It is high time that innovative measures be taken especially when dealing with erosion of the beach and coastal areas.

2. Interest of the private sector in participating in the project activities and how?

Answer: The private sector could participate in various ways, but given the specificity of the project the private sector could provide consultancy services. Other private operators like hotels etc. could participate financially as part of their CSR.

3. What the problems are in getting the private sector to build and run their businesses in a climate-sensitive way?

Answer: The private sector for one, may not link problems that they have to climate change but they do consider things like erosion or sea level rise in their design and EIA. Unfortunately it happens that projects are being put forward and are limited because of some new technology or design or methods used is new or unusual and this is not readily accepted or agreed even though proven efficient in other countries. A lot of time the hindrance lies in putting forward new and innovative measures in Mauritius and there is a reticence in giving permit for those.

4. What are the priorities and needs in relation to adaptation to climate change, and how the Government could help?

Answer: Put more emphasis on climate change when dealing with new projects but also be innovative and open minded for use of new technology and methods.

5. Recommendations/suggestions on ways to proceed with the implementation with the project?

Answer: The involvement of the stakeholders should be well established for the success of the project.

6. How can private sector provides inputs (ways, measures taken, maintenance, awareness raising, etc.)?

Answer: through consultancy services or else means of dissemination of information

Coastal Zone Management Project Proposal to the Adaptation Fund Board -Involvement of the Private Sector

Name: Chandansingh Chutoori

Company: Dagon Ingenieur Conseil Ltee

Contact details: 212 1757 & 254 9766

Questions:

1. What are your views on this project?

Answer: This is a good initiative that need to be sustained

2. Interest of the private sector in participating in the project activities and how?

Answer: This is national initiative and private participation buy-in is OK. We would see private sector inputs in terms of technical know-how and capital investments depending the class of trade.

3. What the problems are in getting the private sector to build and run their businesses in a climate-sensitive way?

Answer: There are both direct and indirect impacts. Unforeseen circumstances lead to unplanned efforts and costs. There is also a situation of unpreparedness in terms of unavailability on know-how and means to mitigate impacts.

4. What are the priorities and needs in relation to adaptation to climate change, and how the Government could help?

Answer: Impacts of climate change to be made aware to all. History and severity of impacts to be disseminated across. Training and awareness to be extended to private sectors depending on their levels on trade and business.

Government should also contemplate on providing fiscal incentives to protective measures that would be implemented.

5. Recommendations/suggestions on ways to proceed with the implementation with the project?

Answer: Consultation and awareness are the main means to go about the implementation. Once consensus have been obtained on a preferred solution there is a need to implement at earlist. Success and failures on implemented options to be shared among all.

6. How can private sector provides inputs (ways, measures taken, maintenance, awareness raising, etc.)?

Answer: Private sector input is immense and would span from know-how to direct financing. However, private sector would like to invest on measures that would yield tangible results. Therefore the private sector should be taken on board at each and every step on the implementation process.

Coastal Zone Management Project Proposal to the Adaptation Fund Board -Involvement of the Private Sector

Name: Mr James Eddy Seenyen/ Mrs Charlene Seenyen-Saramandif

Company: Scene-Ries Consult Ltd

Contact details: seenyen@intnet.mu; Tel: 465 4046/ Fax 466 9691

Questions:

1. What are your views on this project?

We acknowledge and welcome the effort of this ministry to address the problem of climate change which brings in its stride a rise in sea level. Being a small island developing state, we are as vulnerable as our neighbour Maldives and we should altogether come together so to find ways to solve the vulnerability issues of our coastal zone and help in becoming as climate resilient as possible.

As a private sector stakeholder and recognizing the need of all stakeholders to participate in this initiative and work hand in hand for our country, we fully support this programme.

2. Interest of the private sector in participating in the project activities and how?

As stated above, we fully support this programme and we would be keen to enroll and participate in the project activities in collaboration with local and international marine experts to:

- Carry out technical assessment of other vulnerable sites
- Brainstorm on best-approach to address problem
- Carry out the technical design of the coastal protection measure adopted
- Carry out the environmental impact assessment of the proposed coastal protection measure

3. What are the problems in getting the private sector to build and run their businesses in a climate-sensitive way?

Inherent problems may be cited as being: economic considerations, collaboration from the public sector, perception regarding conflict in approach and mindset

4. What are the priorities and needs in relation to adaptation to climate change, and how the Government could help?

- Awareness campaigns among hotel promoters about rise in sea level: communicating problem, adapting to situation
- Awareness campaigns among the population about rise in sea level: communicating problem, adapting to situation and the associated social responsibilities
- Government should encourage inland hotel investment
- Government through Ministry of Housing and Lands should favour leasing of inland site for hotel development
- Harmonize set-back guidelines from High Water Mark for new developments and adopt site specific approach
- Possibility of reviewing a decrease in buffer set-back for some inland projects e.g. buffer zone for stone crushing plant/rock quarry, while at the same time enforcing reasonable mitigative measures

5. Recommendations/suggestions on ways to proceed with the implementation of the project?

- Secure funds from Adaptation Fund Board (AFB)
- Identify segments and sectors knowledgeable and affected by climage-change/ sea-level rise
 e.g. NGOs, private sector, public sector, AHRIM, MOI, coastal villages, Educational
 institutions: University of Mauritius, UTM
- Carry out regular brain-storming sessions with all parties affected: presenting initiative, creating mutual responsability
- Come up with resolutions from each sector and compile all resolutions
- Choose representatives from each sector and present resolution to a general meeting regrouping all sectors

6. How can private sector provide inputs (ways, measures taken, maintenance, awareness raising, etc.)?

- Integrating climate change issues in overall design
- Raise awareness among hotel promoters during project procurement cycle



01 July 2011

The Permanent secretary
Ministry of Environment and SD
Ken Lee Tower,
Cnr Barracks & St Georges Streets
Port Louis

Dear Sir,

Coastal Zone Management Project Proposal to the Adaptation Fund Board -Involvement of the Private sector

Reference is made to the meeting held on Tuesday 28 June 2011 regarding the above mentioned subject.

We would like to inform you that AHRIM; which regroups among others 91 Hotels, is fully supportive to the proposed project and is willing to work in close collaboration with the Ministry of Environment on the project.

We remain at your disposal for any information you may require.

Regards

Yours faithfully,

Vikash Aodhora Research Executive

AHRIM

5TH FLOOR, BARKLY WHARF, CAUDAN WATERFRONT, PORT LOUIS, MAURITIUS TEL.: (230) 211 5630 / 211 4758 FAX: (230) 211 7359

E-MAIL: ahrim@intnct.mu WEBSITE: www.mauritiustourism.org



Tourism Authority.

Subject: Ceastal Zone Management Project Proposal to the Adaptation Fund Board.

In facts with regard to the questions raised during the meeting:

- 1. This project is interesting and laudible.

 It will minimise or solve problems caused
 by climate charge.
- 2. It will mainly affect the private Sector and the Tourism Industry as the interest is on the Coastal Zone. So it is imperative for the private Sector to participate actively and coming up with suitable projects.
- 3. Problems are in massive invostment in buildings and standards in their business to running in a proactive climate change sonsitive way.
- 4. Priorities and needs in relation to climate change is informing and sensitising people about the ireversible and damaging process of climate change. Informative Courpaigns should be launched.

- 5). Sensitioning people about the projects and their necessities.
- 6). The private sector having the funds should involve themselves in taking appropriate anasures in energy souring. They should have buildings with exofriendly measures. The clients and tourists should be asked to be more prone to environment friendly. They should maintain their establishment adequately. The actions should be in three folds: What damage done—should be remedied. What is being done now should be exofriendly. What will be done in the future—should be.

Coastal Zone Management Project Proposal to the Adaptation Fund Board -

Involvement of the Private Sector

Name: Rajiv Bheeroo

Company: Coastal Specialists Ltd

Contact details: 52 B, Avenue Ylang Ylang, Morcellement St Jean, Quatre Bornes,

Mauritius (Tel: (230)4657383/4658401, Fax: (230) 4657383, E-mail:

reefwatchislander@gmail.com)

Questions:

1. What are your views on this project?

Climate change is a real issue and compounded with other anthropogenic impacts, coastal zones

are vulnerable. If left unattended, loss of life and property will be inevitable. Protection and sustainable development of our coastal zone in Mauritius has been in the forefront through appropriate and adaptive legislations, institutional strengthening, capacity building as well as initiation of projects to better understand the dynamics of our coastal zone. However this is a continuing process and adaptation to climate change impact will necessitate well trained scientists as well as dedicated and sustained financial resources. Therefore it is our opinion that this project relates well with the country's pro activeness in terms of preparedness and resilience to climate change impact on the coastal zone

2. Interest of the private sector in participating in the project activities and how?

The private sector, especially those investing in water front properties, has shown excellent initiatives in terms of enhancing and protection of the coastal zone within their respective project area. Hereunder are few examples of projects initiated by the private sector under technical guidance from Coastal Specialists Ltd;

Pearle Beach Hotel at Flic en Flac has under Government recommendations as well as scientific and technical justifications agreed to restore the coastal zone by removal of a concrete wall in the dynamic zone and relocating its hotel to at least 30m setback from the HWM. The overall budget for this initiative has cost the hotel group more than USD 10M. The positive impact on the coastal environment in the region bears testimony to this excellent initiative.

Another excellent public –private partnership project has been the complete restoration of the public beach opposite the Casuarina hotel at Trou aux Biches. Whereas government institution provided backup in terms of regulatory mechanism, Casuarina Ltd has to date invested more than 600,000 USD for the complete scientific study and preparation of design plans as well as implementation of the project. It is projected that Casuarina Ltd will invest a further 100,000 USD for the implementation of an artificial submerged reef. This project is already underway with respect to the design and building of the submerged reef prototype. This design has the ability to improve ecosystem by attracting sea life as well as coral spat and at the same time favours shoaling and accretion of sand nearshore.

3. What the problems are in getting the private sector to build and run their businesses in a

climate-sensitive way?

Talking from the perspective of development of waterfront coastal property, investors do not

pay enough attention to climate related issues nor do they understand basic concepts of marine

sciences and coastal processes although they are generally aware about the importance of coral ecosystem and its contribution towards protection of the coast. These constraints are often cause for taking the wrong decision in designing coastal property as well as trying to address coastal erosion issues by undertaking quick fixes.

In trying to undertake coastal projects, the private sector generally finds the licensing process too heavy and sometimes other social related issues and public outcry discourages them from investing in valid coastal projects.

4. What are the priorities and needs in relation to adaptation to climate change, and how the

Government could help?

Talking of our company policy, capacity building in different fields of marine science, coastal oceanography, geospatial technology as well as advance training in the use of modeling and other tools help us understand and address coastal related issues.

Government can help in being more open towards dissemination of scientific information. This has been a major barrier towards the use and analysis of data. Government should take positive note about relevant expertise that exists in the private sector and concerted effort; public-private, can help better understand and resolve issues related to climate change and impacts on the coastal zone.

5. Recommendations/suggestions on ways to proceed with the implementation with the project?

- Set up a high profile technical committee that also take on board relevant resource person from the private sector and NGOs'.
- Select consultancy firm based on experience, resource personnel back up and technology. In such cases where science and technology would provide the best solution, financial proposal should not necessarily be a deciding factor. A fine balance between technical and financial proposal should go through exhaustive procedures that takes into consideration sound scientific applications.

6. How can private sector provide inputs (ways, measures taken, maintenance, awareness raising, etc.)?

Relevant key elements from the private sector should be invited to voice their opinion in forum related to natural disasters, climate change issues, coastal erosion issues.

Within the framework of good scientific practices, the private sector should be encouraged to undertake innovative coastal projects that addresses coastal erosion/inundation issues., especially where all criteria are respected.

Annex 5: Letter of no objection from the Grand Port-Savanne District Council

1-JUL-8811 15:25 FROM: 6PSDC 238 6274648

T0+2128324

Piir:





THE GRAND PORT - SAVANNE DISTRICT COUNCIL

Our Ref No: M5-53

Your Ref No: ENV/48/2/15 V2

1 July 2011

The Ag. Permanent Secretary
Ministry of Environment and Sustainable Development
2rd Floor
Ken Lee Tower
Barracks Street
Port Louis

Attention; Mr. R. Luximon

Dear Sir

Coastal Zone Management Project proposal at Quatre Socurs

Please refer to letter dated 28 June 2011.

I wish to inform you that the Council has, in principle, no objection regarding the above proposed project.

We remain at your disposal for any information.

Yours faithfully

T. D. Ramkissoon Mungoesing (Mrs.)

f/Ag. Chief Executive

m Luximon

22/860mph.psp

All Correspondence should be addressed to the Chief Executive

District Council Head Office - Rose Bello - Tel.: 627-4542, 627-4575, 627-7633 - Fee: (230) 627-4540 Wisheshie: http://gasdc.intnet.mu , E-mail: gasdc@intnet.mu